

Public Transport Information System Using Android

by Gregorius Satia Budhi

Submission date: 27-Nov-2019 02:37PM (UTC+0700)

Submission ID: 1222721102

File name: 9._Public_Transport_Information_System_Using_Android.pdf (515.01K)

Word count: 1870

Character count: 9821

Public Transport Information System Using Android

2

Agustinus Noertjahyana, Gregorius Satia Budhi,
and Agustinus Darmawan Andilolo

11

Informatics Engineering, Petra Christian University
Jl. Siwalankerto 121-131 Surabaya, 60236

{agust,greg}@petra.ac.id, m26409133@john.petra.ac.id

2

Abstract. Traffic jams are getting higher, making people surabaya thinking of switching from private to public transport vehicles. But the problem that arises is the lack of information about public transportation in Surabaya, so it is quite difficult for people who want to use public transport for transportation.

With the development of technology, especially in the smartphone, which is almost used by most people, the idea emerged to develop an application that can provide information related to public transport service based on mobile technology. Android platform chosen for the current smartphones starting from the lowest price to the highest price is dominated by the Android operating system. Applications developed to help people to be able to choose the transport used while traveling from one place to a particular destination with as little effort as possible. The application is able to assist the selection of an appropriate route, either directly or indirectly.

Keywords: Android, Information System Transportation, Mobile Device.

1 Background

Android-based smart phone technology is increasingly being used by the community. Various types and brands of smart phones that both local and global enliven the smart phone market.

The development of technology and prices are getting cheaper, smart phone with cheap price also is equipped with GPS (Global Positioning System) [1], a technology that can help to find a location from anywhere. This is very helpful in providing information about a location.

Surabaya as the second largest city in Indonesia, have problems in the public transport system. Many people began to leave the public transport as the main option in meeting the transportation needs because quite difficult to get information about the route of public transport [2].

So many public transportation but very little information is available either through the mass media and the Internet. For those reasons, by utilizing the Android technology, where this technology is quite cheap and more people are using it, then this is a pretty interesting idea to be able to develop applications that can help to provide information about public transport service in the city of Surabaya [3].

If the system is developed successfully, it will be easily adopted to be implemented in other areas, so as to help the government to further improve public transport facilities for the people of Indonesia in general.

5

© Springer-Verlag Berlin Heidelberg 2015

R. Intan et al. (Eds.): ICSIT 2015, CCIS 516, pp. 529–538, 2015.

DOI: 10.1007/978-3-662-46742-8_48

Applications developed will be able to help people in Surabaya to maximally utilize public transportation, and even not only the indigenous people of Surabaya but also newcomers can take advantage of public transportation in Surabaya [3].

2 Theory

2.1 Public Transport

Transportation system plays an important role in economic development in an area. The better the transportation system of a region, it will have a positive impact on the economic development of the region [4].

Surabaya, the capital of East Java province, is the second largest city in Indonesia after Jakarta. Surabaya city has grown rapidly in terms of trade and population growth. This leads to the need of transportation have increased significantly. The number of private vehicles, according to data of East Java Police has reached more than 4 million units [5].

With the number of private vehicles is large enough, then Surabaya experiencing traffic congestion problems. To overcome traffic congestion, then the people of Surabaya should be encouraged to switch to public transport. For those reasons, the level of comfort and reliability of the public transport system of choice for workers, students and the community at large.

The main problem in Surabaya is information about public transport. People in Surabaya have difficulty in accessing information about public transportation route, so there is a tendency to use private vehicles.

2.2 Public Transport Profile

Public Transportation in Surabaya consist of: City Bus, Public Passenger Cars (MPU), trains and ships. However, the focus of this research is on Passenger Cars (MPU). Each route has a specific code that is set by Organda (Organisation of National Transport Vehicle On Road). List of routes MPU in Surabaya is in Table 1 [6].

Table 1.

Code	Route
C	Pasar Loak - Sedayu - Karang Menjangan PP
D	Joyoboyo - Pasar Turi - Sidorame PP
E	Petojo - Tanjungsari - Balongsari PP
F	Joyoboyo - Pegirian - Endrosono PP
G	Joyoboyo - Karang Menjangan / Lakarsantri / Karang Pilang PP
H2	Pasar Wonokromo - Pagesangan PP
H2P	Pasar Wonokromo - Terminal Menanggal PP
I	Kupang - Benowo PP
K	Ujung Baru - Kalimas Barat / Pasar Loak PP
L2	Ujung Baru - Sasak - Petojo PP
M	Joyoboyo - Dinoyo - Kayun - Kalimas Barat PP
N	Kalimas Barat - Menur - Bratang PP

Table 1. (Continued)

1 O	Tambak Wedi - Petojo - Keputih PP
O1	Kalimas Barat - Keputih PP
O2 (WK)	Tambak Oso Wilangun (Depan SPBU) - Petojo PP / Tambak Wedi - Keputih - Bratang PP
P	Joyoboyo - Gebang Putih - Kenjeran / Petojo - Ketintang / Joyoboyo - Karang Menjangan - Kenjeran PP
Q	Kalimas Barat - Bratang PP
R	Kalimas Barat - Kapasan - Kenjeran PP
S	Joyoboyo - Bratang - Kenjeran PP
T1	Margorejo - Joyoboyo - Sawahan - Pasar Loak PP
T2	Joyoboyo - Mulyosari - Kenjeran PP
U	Joyoboyo - Rungkut - Wonorejo / Joyobekti PP
V	Joyoboyo - Tambakrejo PP
W	Dukuh Kupang - Kapas Krampung - Kenjeran PP
Y	Joyoboyo - Demak PP
Z	Kalimas Barat - Benowo PP
TV	Joyoboyo - Citra Raya / Manukan Kulon / Banjar Sugihan
DP	Kalimas Barat / Petekan - Manukan Kulon PP
Z1	Benowo - Ujung Baru PP
J	Joyoboyo - Kalianak PP
BK	Bangkingan - Karang Pilang PP
DA	Kalimas Barat - Citra Raya
JTK	Joyoboyo - Tambak Klanggri PP
JTK2	Joyoboyo - Medokan Ayu PP
R1	Kalimas Barat - Nambangan - Kenjeran PP
WLD	Wonoarum - Pasar Loak - Dukuh Kupang PP
WLD2	Bulak Banteng - Dukuh Kupang PP
RT	Rungkut - Pasar Turi PP
LMJ	Lakarsantri - Manukan Kulon - Kalimas Barat PP
BM	Bratang - Perumnas Menanggal PP
JBMN	Joyoboyo - Gunung Anyar PP
LK	Manukan Kulon - Pasar Loak - Kenjeran PP
GL	Pasar Loak - Gadung PP
JK	Joyoboyo - Kalijudan - Kenjeran PP
IM	Benowo - Simokerto
WB	Wonosari - Bratang PP
DKM	Dukuh Kupang - Menanggal PP
DKB	Dukuh Kupang - Benowo PP
BJ	Benowo - Kalimas Barat PP
RDK	Dukuh Kupang - Benowo PP
UBB	Ujung Baru - Bratang PP
UBK	Ujung Baru - Kenjeran PP
JMK	Kenjeran - Kalimas Barat PP
KIP1	Kutisari Indah - Petojo PP (Lewat Tengah) PP
KIP2	Kutisari Indah - Petojo PP (Lewat Timur) PP
GS	Gunung Anyar - Sidorame PP
RBK	Rungkut Barata - Kenjeran PP
DWM	Balongsari - Pangkalan Karah PP

2.3 Android

Android is a software for smartphones that includes an operating system, middleware and key applications that are released by Google [7].

To make it easier to develop applications on the Android platform requires Android SDK, Tools API (Application Programming Interface) using the Java programming language.

Android Development Tools (ADT) is a plugin that is designed for the Eclipse IDE that make it easier to develop Android applications. By using ADT for Eclipse, it will be easier to create applications Android project, create a GUI application, and add other components. In addition, it can build Android package (.apk) that are used to distribute Android applications.

2.4 Google MAPS

Google Maps is an online map application service provided by Google for free. Google Maps officially accessible through the site <http://maps.google.com>. Service is very interactive google maps, maps in the slide according to user needs and the level of zoom can be adjusted [8].

Google Maps has many features that can be used eg location search based on certain keywords, such as a name, city, or road, and able to perform the calculation of the travel route from the starting location to the destination.

3 Design System

3.1 System Architecture

Referring to the public transport route as in Table 1, the transport information system developed using google maps to perform routes calculations, and data is saved to the server that can be accessed via the Internet.

There are two functions in the system: administrator and user. The administrator in charge to enter all the data into routes server, while the user is only able to request to the server on a particular routes and the server provides the results to the user.

System architecture diagram can be seen in Figure 1.

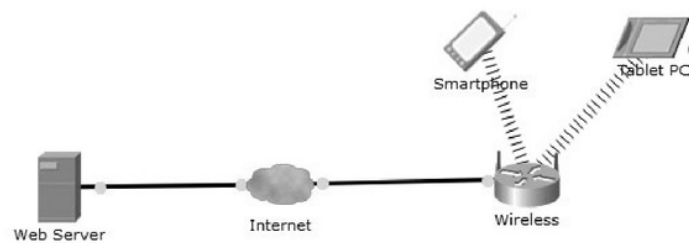


Fig. 1. System Architecture Diagram

3.2 Design Flowchart

Design Flowchart of Administrator Function can be seen in Figure 2.

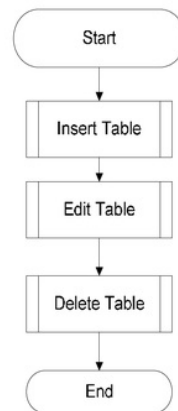


Fig. 2. Flowchart of Administrator Function

3.3 System on Android

Android system begins with the way the user make a selection starting location and destination.

At the destination, the user has three options: choose a destination by street name, place name, or select from the map.

Next the system will process and deliver the results to the user. When user presses the button MAP, then the user will be taken to a page that displays the position of each path traversed by public transport.

4 Implementation

4.1 Web Administrator

On the Web Administrator, there is a page to add street code and name of the street. When Insert button is pressed, the new data will be entered into the database.

At the bottom there is a function to add the location. This function is in the form of ID location that serves to explain the location of a street, street ID based on the code of the street that has been defined at the top.

Latitude and Longitude are used to store data based on the existing location on the map. The function of the web administrator can be seen in Figure 3.

INSERT STREET CODE

ID Street : J459

Street Name :

Insert

INSERT LOCATION

ID Location : L056

ID Street : J001 - Terminal Purabaya

Latitude :

Longitude :

J001 - Terminal Purabaya

J002 - A. Yani

J003 - Darmo

J004 - Basuki Rahmat

J005 - Embong Malang

J006 - Blauran

J007 - Bubutan

J008 - Tugu Pahlawan

J009 - Indrapura

J010 - Rajawali

J011 - Perak Barat

J012 - Greges

J013 - Kallanak

J014 - Terminal Ujung Baru

J015 - Terminal Tambak Oso Wilangan

J016 - Perak Timur

J017 - Sikatan

J018 - Pahlawan

J019 - Kramat Gantung

J020 - Tunjungan

Fig. 3. Web Administrator

4.2 Implementation on Android

Implementation of Transport Information System in the form of Android-based applications. The main page of the application can be seen in Figure 4. There is an input to enter the starting location (Lokasi Awal), or take a position on the map (Ambil Posisi).

For the location of Interest, there are two options, namely by street or by location. If the user selects a street, by entering the name of the destination street. If the user selects a location, by entering a name in the text box. Process of the user to determine the location of the destination by street or location can be seen in Figure 5.

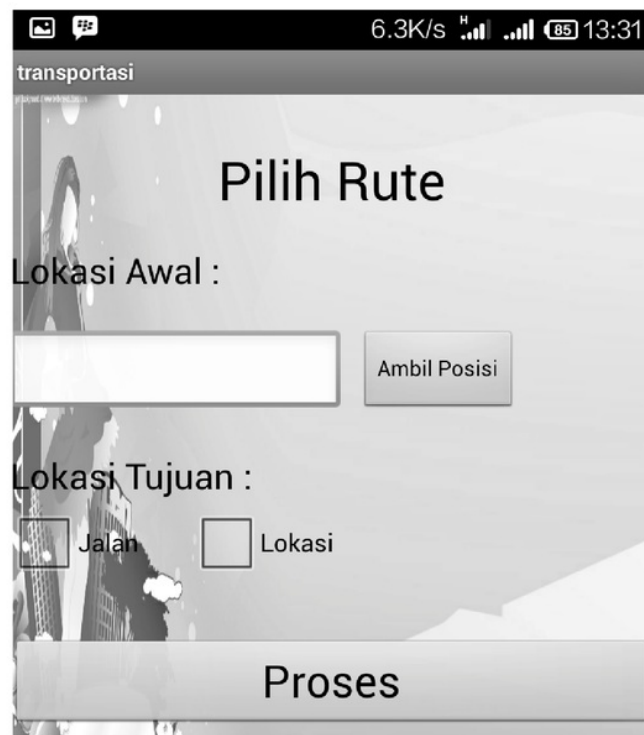


Fig. 4. Main Page of Application

transportasi

0.00K/s 13:31

Pilih Rute

Lokasi Awal :

Siwalankerto

Ambil Posisi

Lokasi Tujuan :

☒ Jalan ☐ Lokasi

Manyar Kertoarjo

Lat: -7.280103 Long: 112.767191

Maps

Proses

Fig. 5. User selection of Destination

Search results based on the location of the start and destination can be seen in Figure 6.



Fig. 6. Search Result

5 Conclusion

Based on testing performed, the application is able to perform these searches, either directly or indirectly. However, to search for a location, can not be precise because of the limitations of existing public transport. Advice that can be given is the development using a variety of public transportation, not only one kind only.

References

1. Anderson, R.E.: Building a Transportation Information System Using Only GPS and Basic SMS Infrastructure (2009), http://depts.washington.edu/ddi/publications/ictd_2009_starbus_final.pdf
2. Dwiky, A.: Desain Dan Implementasi Sistem Informasi Rute Angkutan Umum Daerah Surabaya Menggunakan Visual Basic 6. Surabaya. UPN Veteran, Jawa Timur (2012)
3. Andilolo, D.A., Agustinus, N., Gregorius, S.: Perancangan Dan Pembuatan Aplikasi Informasi Transportasi Umum Di Surabaya Berbasis Android Surabaya. Universitas Kristen Petra (2014)
4. Weisbrod, G.: Models to predict the economic development impact of transportation projects: historical experience and new applications. *The Annals of Regional Science* 42(3) (September 2008)
5. Anonim (2013), http://www.surabayakita.com/index.php?option=com_content&view=article&id=5679:tambah-tahun-surabaya-tambah-macet&catid=25&Itemid=0
6. Profil Transportasi Kota Surabaya, <http://www.surabaya.go.id/infokota/index.php?id=7> (last accessed December 29, 2014)
7. Safaat, N.: Pemograman Aplikasi *Mobile Smartphone* and *Tablet PC* Berbasis Android. Penerbit Informatika, Bandung (2012)
8. Shodiq, A.: Tutorial Dasar Pemograman Google Maps API (2012)

Public Transport Information System Using Android

ORIGINALITY REPORT

32%

SIMILARITY INDEX

22%

INTERNET SOURCES

10%

PUBLICATIONS

11%

STUDENT PAPERS

PRIMARY SOURCES

1

www.per4an.com

Internet Source

10%

2

www.springerprofessional.de

Internet Source

9%

3

Budi Yulianto, Setiono. "Implementation of android-based urban freight transport violation reporting application in Surakarta city", AIP Publishing, 2018

Publication

3%

4

Andi Nur Rachman, Indra Mahdi, Agi Nurhidayah, Anto Purwanto, SR Cecep Muhamad. "Mapping of mercury pollution in GIS-based small-scale mining (case study: Cineam Tasikmalaya District)", IOP Conference Series: Earth and Environmental Science, 2019

Publication

2%

5

"Document Searching Engine Using Term Similarity Vector Space Model on English and Indonesian Document", Communications in Computer and Information Science, 2015.

1%

6	Submitted to University of Malaya Student Paper	1%
7	Mohammad Ali, Humayun Ali, Zahid Anwar. "Enhancing Stealthiness & Efficiency of Android Trojans and Defense Possibilities (EnSEAD) - Android's Malware Attack, Stealthiness and Defense: An Improvement", 2011 Frontiers of Information Technology, 2011 Publication	1%
8	"Feature Extraction for Java Character Recognition", Communications in Computer and Information Science, 2015. Publication	1%
9	repository.sb.ipb.ac.id Internet Source	1%
10	Submitted to University of Central England in Birmingham Student Paper	1%
11	piyosyachreza.blogspot.com Internet Source	1%