

# JOURNAL OF ENGINEERING AND APPLIED SCIENCES



Dedicated to the advancement of engineering and technology

Volume 9 Number 10 October 2014 ISSN 1819-6608

Published by

Asian Research Publishing Network Islam abad-Pakistan www.arpnjournals.com

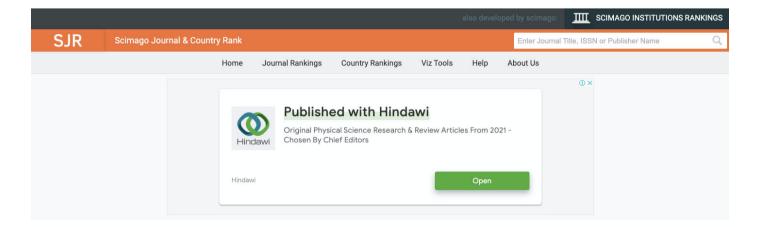
## Bukti Jurnal Terindeks Scopus https://www.scopus.com/sourceid/21100200825#tabs=0

Scopus Preview		Q Author Search	Sources ⑦	<b></b> Create account	nt Sign in
Source details				Feedback > 🛛 C	Compare sources >
ARPN Journal of Engine Scopus coverage years: 2009, from	eering and Applied Sciences 2011 to Present			CiteScore 2021 1.0	0
Publisher: Asian Research Publishi ISSN: 1819-6608 Subject area: (Engineering: General Engine				SJR 2021 0.252	Ū
Source type: Journal View all documents > Set document a	lert Save to source list Source Homepage			SNIP 2021 0.374	Ū
CiteScore CiteScore rank & trenc	Scopus content coverage				
CiteScore 2021 CiteScore 2021 CiteScore 2021 CiteScore rank 2021 Category Engineering General Engineering View CiteScore methodology > CiteScore I	- 2021 0.8 = 1,852 Documents to date Last updated on 05 October, 2022 • Updated monthly Rank Percentile				
About Scopus What is Scopus Content coverage Scopus blog Scopus API Privacy matters	Language 日本語版を表示する 查看简体中文版本 查看繁體中文版本 Просмотр версии на русском язык	e	Customer Se Help Tutorials Contact us	rvice	
ELSEVIER	Terms and conditions <i>i</i> Privacy policy <i>i</i> Copyright © Elsevier B.V <i>i</i> . All rights reserved. Scopus® is a reg We use cookies to help provide and enhance our service and taik			pokies 7.	<mark>≪</mark> RELX

## Bukti Artikel Terindeks Scopus https://www.scopus.com/authid/detail.uri?authorId=55902414900

Scopus Preview	Q Author Searc	h Sources ⑦ ፹	Create account Sign in
	This author profile is generated by Scopus Learn more		
	Tjahyana, Lady Joanne		
	<ul> <li>Universitas Kristen Petra, Surabaya, East Java, Indonesia</li> <li><u>Connect to ORCID</u></li> </ul>		
	🏉 Edit profile 🗘 Set alert 🙊 Potential author matches 🕒 Export to	SciVal	
Metrics overview	Document & citation trends	Most contributed Topi	ics 2017–2021 🕦
3 Documents by author 9 Citations by 9 documents 1 <i>h</i> -index: View <i>h</i> -graph	1 Suppod 2013 Documents • Citations 2021	This author has no topics at about topics in general. Lea View all Topics	t the moment. To learn why, or more rrn more about Topics 계
	<b>3 Documents</b> Cited by 9 Documents 0 Preprints 2 Co	-Authors 0 Topics 0 Awa	arded Grants
	<b>Note:</b> Scopus Preview users can only view an author's last 10 documents, while most c Check your institution's access to view all documents and features.	ther features are disabled. Do you ha	ve <u>access</u> through your institution?
	Export all Add all to list		Sort by Date (newest)
> View list in search results format	Book Chapter		
> View references	Android and iOS hybrid applications for Surabaya public transport information		0 Citations
💭 Set document alert	Setiabudi, D.H., Tjahyana, L.J. Lecture Notes in Electrical Engineering, 2016, 365, pp. 607–617 Show abstract 🗸 Related documents		Clations
	Article Interactive map routes for public transportation in Surabaya running on smartphones and tablets Setiabudi, D.H., Tjahyana, L.J. ARPN Journal of Engineering and Applied Sciences, 2014, 9(10), pp. 1811–1816 Show abstract V Related documents		1 Citations
	Conference Paper • Open access Mobile learning application based on hybrid mobile application technology running on Android smartphone and Blackberry Setiabudi, D.H., Tjahyana, L.J., Winsen Proceedings - International Conference on ICT for Smart Society 2013: "Think Ecosystem Act Convergence", ICISS 2013, 2013, pp. 147–151, 6588081 Show abstract V Related documents		<b>8</b> Citations
			Back to top
About Scopus	Language	Customer Service	
What is Scopus	日本語版を表示する	Help	
Content coverage	查看简体中文版本	Tutorials	
Scopus blog Scopus API	查看繁體中文版本 Просмотр версии на русском языке	Contact us	
Privacy matters	прознотр верени на русском лавие		
ELSEVIER	Terms and conditions A Privacy policy A		
	Copyright $\bigcirc$ Elsevier B.V $\urcorner$ . All rights reserved. Scopus <sup>®</sup> is a registered trademark of E We use cookies to help provide and enhance our service and tailor content. By continui		RELX

## Bukti Screenshot SJR - Q3 https://www.scimagojr.com/journalsearch.php?q=21100200825&tip=sid

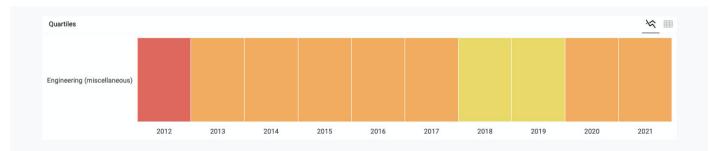


## ARPN Journal of Engineering and Applied Sciences 8

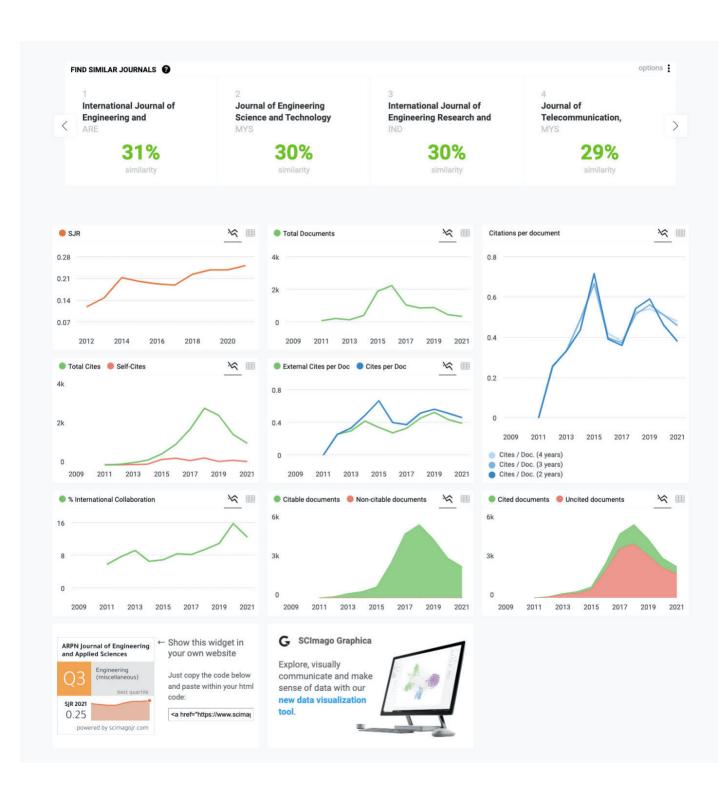
COUNTRY Pakistan Universities and research institutions in Pakistan	SUBJECT AREA AND CATEGORY Engineering Engineering (miscellaneous)	PUBLISHER	H-INDEX
PUBLICATION TYPE	ISSN	COVERAGE	
Journals	18196608	2009, 2011-2021	

SCOPE

Information not localized



## Bukti Screenshot SJR - Q3 https://www.scimagojr.com/journalsearch.php?q=21100200825&tip=sid





#### **Fwd: ARPN Acceptance Letter**

**Djoni H. Setiabudi** <djonihs@peter.petra.ac.id> To: Joanne Tj <joanne@peter.petra.ac.id>

-----Forwarded message ------From: <icesti2014@icesti.org> Date: Mon, Sep 1, 2014 at 12:02 PM Subject: ARPN Acceptance Letter To: <djonihs@petra.ac.id>

Dear Djoni Haryadi Setiabudi,

Herewith we send you ARPN acceptance letter for your reference.

We would also like to remind you few things about conference schedule :
We will publish parallel session schedule for each paper in our website soon. Please monitor our website regularly.
To keep timeliness of conference event, the committee suggests the authors to prepare presentation materials before the event and submit all presentation files to the committee at conference desk on September 10, 2014 12.00-18.00PM or September 11, 2014 08.00-09.00AM.

Do not hesitate to contact us if you still have any concern.

Best Regards, ICESTI 2014 Committee

LoA\_Djoni H. Setiabudi.doc 71K 19 October 2022 at 11:02

### Asian Research Publishing Network ARPN Journal of Engineering and Applied Sciences - ISSN 1819-6608



House No. 407, Street No. 15, Shahzad Town, Islamabad-45500, Pakistan URL: http://www.arpnjournals.com E-mail: arpn@arpnjournals.com

Mr. Djoni H. Setiabudi Informatics Department Petra Christian University Surabaya Indonesia

August 28, 2014

### Subject: LETTER OF ACCEPTANCE

Dear Mr. Djoni H. Setiabudi,

The Asian Research Publishing Network (ARPN) has accepted your research paper titled "Interactive map routes for public transportation in Surabaya running on smart phones and tablets" for publication in the ARPN Journal of Engineering and Applied Sciences. Your paper will be published in Vol. 9, No. 10, October 2014 Issue.

Looking forward to your continued cooperation.

Sincerely yours

JICGami

For **Asian Research Publishing Network** 



Welcome to ARPN Journal of Engineering and Applied Sciences

ш	-	10.0	<b>•</b>
	-	_	-

- Archive
- Submit Paper
- Author Guidelines
- **Editorial Board**
- **Publication Fee**
- Status of upcoming papers

ANNOUNCEMENT Call For Research Papers online publishing

ARPN Journal of Engineering and Applied Sciences



powered by scimagojr.com

**ARPN Journal of Engineering and Applied Sciences (ISSN 1819-6608)** is an online peer-reviewed International research journal aiming at promoting and publishing original high quality research in all disciplines of engineering sciences and technology.

All research articles submitted to ARPN-JEAS should be original in nature, never previously published in any journal or presented in a conference or undergoing such process across the globe. All the submissions will be peer-reviewed by the panel of experts associated with particular field. Submitted papers should meet the internationally accepted criteria and manuscripts should follow the style of the journal for the purpose of both reviewing and editing. Our mission is .....

- In cooperation with our business partners, lower the world-wide cost of research publishing operations.
- Provide an infrastructure that enriches the capacity for research facilitation and communication, among researchers, college
  and university teachers, students and other related stakeholders.
- Reshape the means for dissemination and management of information and knowledge in ways that enhance opportunities for research and learning and improve access to scholarly resources.
- Expand access to research publishing to the public.
- Ensure high-quality, effective and efficient production and support good research and development activities that meet or exceed the expectations of research community.

### Scope of Journal of Engineering and Applied Sciences

- Engineering Mechanics
- Surveying
- Modeling & Simulations
- Manufacturing Technologies
- Metallurgy
- Electronic Communication Systems
- Mining & Minerals
- Applied Sciences
- Chemical Engineering
- Tube Wells & Pumps

- Construction Materials
- Fluid Mechanics & Hydraulics
- Thermodynamics
- Refrigeration & Air-conditioning
- Automatic Control Systems
- Agricultural Machinery & Equipment
- Mechatronics
- Public Health Engineering
- Hydrology
- Structures



ARPN Journal of Engineering and Applied Sciences

Home

**Archive** 

Submit Paper

**Author Guidelines** 

**Editorial Board** 

**Publication Fee** 

### **Editorial Board**

Editor-in-Chief: Engr. J. K. Tarakzai (PAKISTAN)

#	Editors	Country
1	Prof. Dr. R. J. Godwin	UNITED
T	Prof. Dr. R. J. Godwin	KINGDOM
2	Prof. Dr. Erik Valdemar Cuevas Jimenez	GERMANY
3	Prof. Dr. Hamou SADAT	FRANCE
4	Dr. Mohammad Aminul Islam	JAPAN
5	Prof. Dr. Kui Fu Chen	CHINA
6	Prof. Dr. M. Ashraf Chaudhry	NEW ZEALAND
7	Prof. Dr. A. Sermet Anagun	TURKEY
8	Prof. Dr. Ashraf Mohamed Hemeida	Saudi Arabia
9	Prof. Dr. Krishna Murari Pandey	INDIA
10	Prof. Dr. Magdy A. Ezzat	EGYPT
11	Prof. Dr. Roberto Brighenti	ITALY
12	Dr. Anurag Misra	INDIA
13	Prof. Dr. Adel M. ALIMI	TUNISIA
14	Prof. Dr. Arun Kumar Gupta	INDIA
15	Prof. Demetrios V. Bandekas	GREECE
16	Prof. Dr. Bensafi Abd-El-Hamid	ALGERIA
17	Dr. Rajanish K. Kamat	INDIA
18	Prof. Dr. Asma Thamir Ibraheem	IRAQ
19	Prof. Dr. Sylejman Hyseni	KOSOVO
20	Prof. Dr. Haider Zaman	Saudi Arabia
20	Prof. Dr. Debojyoti Mitra	INDIA
	Prof. Dr. Debolvoti Mitra	
21 22 23	Prof. Dr. Pandian VASANT Prof. Dr. Prakash MMS Kinthada	MALAYSIA INDIA
22	Prof. Dr. Pandian VASANT	MALAYSIA
22	Prof. Dr. Pandian VASANT Prof. Dr. Prakash MMS Kinthada Associate Editors	MALAYSIA
22 23	Prof. Dr. Pandian VASANT Prof. Dr. Prakash MMS Kinthada Associate Editors Dr. Dongning Li	MALAYSIA INDIA USA
22 23 1 2	Prof. Dr. Pandian VASANT Prof. Dr. Prakash MMS Kinthada Associate Editors Dr. Dongning Li Dr. Suheyla Yerel	MALAYSIA INDIA USA TURKEY
22 23 1 2 3	Prof. Dr. Pandian VASANT Prof. Dr. Prakash MMS Kinthada Associate Editors Dr. Dongning Li Dr. Suheyla Yerel Dr. Guoxiang Liu	MALAYSIA INDIA USA TURKEY USA
22 23 1 2 3 4	Prof. Dr. Pandian VASANT Prof. Dr. Prakash MMS Kinthada Associate Editors Dr. Dongning Li Dr. Suheyla Yerel Dr. Guoxiang Liu Dr. Nadeem Anjum	MALAYSIA INDIA USA TURKEY USA PAKISTAN
22 23 1 2 3 4 5	Prof. Dr. Pandian VASANT Prof. Dr. Prakash MMS Kinthada Associate Editors Dr. Dongning Li Dr. Suheyla Yerel Dr. Guoxiang Liu Dr. Nadeem Anjum Engr. Malini Sarah Philip	MALAYSIA INDIA USA TURKEY USA PAKISTAN NORWAY
22 23 1 2 3 4 5 6	Prof. Dr. Pandian VASANT Prof. Dr. Prakash MMS Kinthada Associate Editors Dr. Dongning Li Dr. Suheyla Yerel Dr. Guoxiang Liu Dr. Nadeem Anjum Engr. Malini Sarah Philip Dr. K.V.L.N. Acharyulu	MALAYSIA INDIA USA TURKEY USA PAKISTAN NORWAY INDIA
22 23 1 2 3 4 5 6 7	Prof. Dr. Pandian VASANT Prof. Dr. Prakash MMS Kinthada Associate Editors Dr. Dongning Li Dr. Suheyla Yerel Dr. Guoxiang Liu Dr. Nadeem Anjum Engr. Malini Sarah Philip Dr. K.V.L.N. Acharyulu Engr. Mohammad Khalily Dermany	MALAYSIA INDIA USA TURKEY USA PAKISTAN NORWAY INDIA IRAN
22 23 1 2 3 4 5 6 7 8	Prof. Dr. Pandian VASANT Prof. Dr. Prakash MMS Kinthada Associate Editors Dr. Dongning Li Dr. Suheyla Yerel Dr. Guoxiang Liu Dr. Nadeem Anjum Engr. Malini Sarah Philip Dr. K.V.L.N. Acharyulu Engr. Mohammad Khalily Dermany Dr. Lamyaa- Gamal Eldeen Taha	MALAYSIA INDIA USA TURKEY USA PAKISTAN NORWAY INDIA IRAN EGYPT
22 23 1 2 3 4 5 6 7	Prof. Dr. Pandian VASANT Prof. Dr. Prakash MMS Kinthada Associate Editors Dr. Dongning Li Dr. Suheyla Yerel Dr. Guoxiang Liu Dr. Nadeem Anjum Engr. Malini Sarah Philip Dr. K.V.L.N. Acharyulu Engr. Mohammad Khalily Dermany Dr. Lamyaa- Gamal Eldeen Taha Dr. OM Prakash Singh	MALAYSIA INDIA USA TURKEY USA PAKISTAN NORWAY INDIA IRAN
22 23 1 2 3 4 5 6 7 8 9 9 10	Prof. Dr. Pandian VASANT Prof. Dr. Prakash MMS Kinthada Associate Editors Dr. Dongning Li Dr. Suheyla Yerel Dr. Guoxiang Liu Dr. Nadeem Anjum Engr. Malini Sarah Philip Dr. K.V.L.N. Acharyulu Engr. Mohammad Khalily Dermany Dr. Lamyaa- Gamal Eldeen Taha Dr. OM Prakash Singh Engr. Seyyed Mohammad Reza Farshchi	MALAYSIA INDIA USA TURKEY USA PAKISTAN NORWAY INDIA IRAN EGYPT INDIA IRAN
22 23 1 2 3 4 5 6 7 7 8 9 9 100 11	Prof. Dr. Pandian VASANT Prof. Dr. Prakash MMS Kinthada Associate Editors Dr. Dongning Li Dr. Suheyla Yerel Dr. Guoxiang Liu Dr. Nadeem Anjum Engr. Malini Sarah Philip Dr. K.V.L.N. Acharyulu Engr. Mohammad Khalily Dermany Dr. Lamyaa- Gamal Eldeen Taha Dr. OM Prakash Singh Engr. Seyyed Mohammad Reza Farshchi Dr. Muhammad Imran Din	MALAYSIA INDIA USA TURKEY USA PAKISTAN NORWAY INDIA IRAN EGYPT INDIA IRAN PAKISTAN
22 23 1 2 3 4 5 6 7 7 8 9 9 10 11 12	Prof. Dr. Pandian VASANT Prof. Dr. Prakash MMS Kinthada Associate Editors Dr. Dongning Li Dr. Suheyla Yerel Dr. Guoxiang Liu Dr. Nadeem Anjum Engr. Malini Sarah Philip Dr. K.V.L.N. Acharyulu Engr. Mohammad Khalily Dermany Dr. Lamyaa- Gamal Eldeen Taha Dr. OM Prakash Singh Engr. Seyyed Mohammad Reza Farshchi Dr. Muhammad Imran Din Dr. José Carlos Páscoa Marques	MALAYSIA INDIA USA TURKEY USA PAKISTAN NORWAY INDIA IRAN EGYPT INDIA IRAN PAKISTAN PORTUGAL
22 23 1 2 3 4 5 6 7 8 9 9 10 11 12 13	Prof. Dr. Pandian VASANT Prof. Dr. Prakash MMS Kinthada Associate Editors Dr. Dongning Li Dr. Suheyla Yerel Dr. Guoxiang Liu Dr. Nadeem Anjum Engr. Malini Sarah Philip Dr. K.V.L.N. Acharyulu Engr. Mohammad Khalily Dermany Dr. Lamyaa- Gamal Eldeen Taha Dr. OM Prakash Singh Engr. Seyyed Mohammad Reza Farshchi Dr. Muhammad Imran Din Dr. José Carlos Páscoa Marques Engr. Fawwaz Jinan Jibrael Jabri	MALAYSIA INDIA USA USA PAKISTAN NORWAY INDIA IRAN EGYPT INDIA IRAN PAKISTAN PORTUGAL IRAQ
22 23 1 2 3 4 5 6 7 7 8 9 9 10 11 12	Prof. Dr. Pandian VASANT Prof. Dr. Prakash MMS Kinthada Associate Editors Dr. Dongning Li Dr. Suheyla Yerel Dr. Guoxiang Liu Dr. Nadeem Anjum Engr. Malini Sarah Philip Dr. K.V.L.N. Acharyulu Engr. Mohammad Khalily Dermany Dr. Lamyaa- Gamal Eldeen Taha Dr. OM Prakash Singh Engr. Seyyed Mohammad Reza Farshchi Dr. Muhammad Imran Din Dr. José Carlos Páscoa Marques	MALAYSIA INDIA USA USA PAKISTAN NORWAY INDIA IRAN EGYPT INDIA IRAN PAKISTAN PORTUGAL IRAQ INDIA
22 23 1 2 3 4 5 6 7 8 9 9 10 11 12 13	Prof. Dr. Pandian VASANT Prof. Dr. Prakash MMS Kinthada Associate Editors Dr. Dongning Li Dr. Suheyla Yerel Dr. Guoxiang Liu Dr. Nadeem Anjum Engr. Malini Sarah Philip Dr. K.V.L.N. Acharyulu Engr. Mohammad Khalily Dermany Dr. Lamyaa- Gamal Eldeen Taha Dr. OM Prakash Singh Engr. Seyyed Mohammad Reza Farshchi Dr. Muhammad Imran Din Dr. José Carlos Páscoa Marques Engr. Fawwaz Jinan Jibrael Jabri	MALAYSIA INDIA USA USA PAKISTAN NORWAY INDIA IRAN EGYPT INDIA IRAN PAKISTAN PORTUGAL IRAQ

Archive | Feedback | Contact Us | Links | Site Map

ISSN 1819-6608



ARPN Journal of Engineering and Applied Sciences

Home

Archive

Submit Paper

**Editorial Board** 

Search Goog e Custom Search October 2014 | Vol. 9 No. **ARPN Journal of Engineering and Applied Sciences** 10 Title: Analysis and implementation of operational security management on computer center at the university Author (s): Ibnu Gunawan, Agustinus Noertjahyana and Hartanto Rusli Abstract: This paper presents how to asses an operational security management on computer center at the **Author Guidelines** University X. In carrying out operations using information technology-based computer network, it is an organization needs to consider factors in information systems security. The Security of communication networks is absolutely necessary to be able to provide continuous service to its users. Most of the staff was involved in the making of this security policy, often feel confused in starting to work, due to not having enough experience or feeling that it will not require a policy because there was no incident related to a security policy. To resolve these problems, we need a tool to help the staff in making the security system design that is structured with implementation modules sourced from security policy **Publication Fee** and risk management module so that it can be monitored if an error occurs. In last section, this paper show how to testing by using the engine to perform the questionnaire calculations, making planning and operations. Occurs similarity between the results of risk management high risk states with a CISSP standard studied on a case study. Full Text Title: Design and construction of EGG shaped microstrip antenna with circular slot for ultra wideband frequency (UWB) applications Author (s): Rudy Yuwono, Fitria Kumala Trisna, Erfan Achmad Dahlan, Endah BP and Aisah We proposed an egg shaped microstrip antenna with circular slot for Ultra Wideband Frequency (UWB) Abstract: applications. The Antena was investigated by performing simulation and measurement. The antenna was fabricated on Phenolic White Paper materials - FR4 with dielectric constant ( $\epsilon_r$ ) = 4.5 and thicknes of 1.6 mm. From simulations and measurements, our antenna achieved UWB operating frequency of 1000 to 2700 MHz with a bandwidth of 1700 MHz. The highest gain value located at a frequency of 1.5  $\,$ GHz of 5.25 dBi. The radiation pattern of antenna is bidirectional. Full Text Title: Design of dual band antenna for wireless MIMO communication systems Author (s): M. M. Saad, J. M Yusoff, K.A. Abd Rashid, M. Senon, J.S. Hamidon, M. N. Husain, M. Z. A Abd Aziz and A. R. Othman This paper presents the design of dual band antenna by using C-shape slot technique. There are three Abstract: design of different combination C-slot. The antenna is design at operating frequnecy of 2.4 GHz and 5.2 GHz ISM band. All antenna are design based on microstrip structure element and simulated by using Microwave CST Studio software. Then, the designed antenna was fabricated on FR4 board with dielectric constant of 4.7 and tangent loss of 0.019. All antenna can work at dual band frequency band with 90 % efficiency. The Three shape slot design has the widest bandwidth at both frequency band. Besides that, C shape slot technique can reduce the physical size of the antenna up to 50 %. Full Text Title: Design single stage LNA using L-matching network for WiMAX applications

Author (s): J Sam Hamidon, Mohd Nor Husain, Abdul Rani Othman, Kamil Pongot, Kamarul Ariffin Abd. Rashid, Muhammad Majdi Saad, Mohamad Tarmizy Ahmad and Misida Senon Abstract:

This paper presents a design single stage low noise amplifier(LNA) using L-matching technique for WiMAX applications. The amplifier use FHX76LP Low Noise SuperHEMT FET. The LNA designed used Lmatching network consisting of lump reactive element at the input and the output terminal. The LNA produced gain of 18.34dB and noise Figure (NF) of 1.34dB. Furthermore, the input reflection ( $S_{11}$ ) and output return loss(S $_{22}$ ) are -16.25dB and -7.52dB respectively. The bandwidth of the amplifier recorded is 1.24GHz. The input sensitivity is compliant with the IEEE 802.16 standards.

Full Text

Title: Fuzzy multi-criteria evaluation of research materials based on learning style

Author (s): Livana Shuib, Adeleh Asemi Zavareh and Rukaini Abdullah

Abstract: Current Research Materials (RM), obtained through internet search, is not in accordance with students' Learning Styles (LS). This study aims to evaluate and rank RM based on students' LS. A fuzzy evaluation method is proposed to evaluate and rank research material based on learning style. This method is able to deal with multiple critical factors, in order to evaluate RM. The fuzzification scale of linguistic variables is designed based on the expression method of fuzzy variables by students with specific learning styles. The proposed method was used to rank 10 obtained RM, in a particular research topic, for various LS. The ranking results were compared with the order of RM in a current

Full Text

Title:	Ductility of the	precast and	monolith	concrete on	beam-column	joints under	cyclic lo	ading

Author (s): Mardewi Jamal, Herman Parung, M. Wihardi Tjaronge and Victor Sampebulu

Dioni H. Setiabudi and Lady Joanne Tiahyana

The use of precast construction in recent years is increasing rapidly, and therefore has several Abstract: advantages over conventional constructs which can provide high guality control, efficient in manufacturing of construction, can save time and costs and can reduce construction waste resulting from the use of formwork. One important part of the work is the work on the construction of precast beam-column connections, connection areas need to be designed such that it can meet the criteria of strength and ductility of the main building in case of earthquake loads. This study is an experimental study to investigate the ductility of precast concrete compared to monolith construction on the beamstudy to investigate the ductility of precast concrete compared to monolith construction on the beam-column joints structure subjected to cyclic loading. Test specimen consists of 2 beam-column joints, 1 precast construction (PC) and 1 monolith construction (MC) is made with a full-scale 1: 1. Column dimensions are 300 x 300 x 2600 mm and beam 200 x 250 x 1500 mm. connecting the precast concrete is a straight model, spliced using cement grout. Testing was conducted using displacement control, with the gradual type. The study reveals that PC has higher ductility compared with MC. Ductility of PC,  $\mu = 4,379$ , while the MC,  $\mu = 2,333$ .

Full Text

#### Title: Author (s):

Abstract:

Interactive map routes for public transportation in Surabaya running on smartphones and tablets

The public transportation in Surabaya is quite varied, whether bus or minibus (called bemo). But that mass transportation is not interesting for Surabaya citizens to use. One problem is that the information about public transportation is not available completely. Department of Transportation of Surabaya already has a website, but not yet contain complete information on maps and public transportation routes. This study was conducted to address the lack of route information of public transportation in Surabaya by creating an online guide that can be accessed by passengers to get complete information on maps and travel routes for public transportation which is made interactive, simple, accessible and appropriate transport adapted to the conditions in the city of Surabaya. This research will develop the responsive websites that can be used on various types of smartphones and tablets using Android operating systems. Maps and routes are obtained from Department of Transportation of Surabaya. Survey was done by distributing questionnaires to determine the needs of the passengers of public transportation. Maps and route are developed using OpenStreetMap, Ajax, Javascript, XML, OpenLayer, PostgreSQL, PostGIS, Apache and PHP programming language. Passengers simply entering the destination of his journey could be the name of the street or landmarks and public places. The system will automatically choose the alternative route of bemo they should take, including the routes to reach the destination. The information includes the connecting route of bemo if the routes need to be connected by more than one route of bemo. Also the information regarding the price to be paid. From the test results, responsive website can adapt to a wide range of smartphones with a variety of screen sizes, from 3.5 inch to 5 inch smartphones and 7 inch tablets. However, there is a little difficulties for 3.5 inch smartphones to touch the button on the screen because the screen size is too small.

Full Text

Title: On-line monitoring system of water leakage detection in pipe networks with artificial intelligence

Author (s):

Abstract:

A. Ejah Umraeni Salam, Muh. Tola, Mary Selintung and Farouk Maricar

This research aims to detect the leakage of pipeline by computerized on-line system using pressure analysis, as a determinant of the leakage in a pipe. At the first stage, the data is obtained from pressure changed at each location of the leakage and taken from the EPANET, a hydraulic modelling system, as simulated data. The simulation data consist of input data, in the form of pressure at each junction, and the output data, in the form of magnitude and location of leakage. Furthermore, the data is processed using one of the Artificial Intelligence methods, The Radial Basis Function Neural Network (RBF-NN), which has two phases: the learning and testing phases. The test results of the method of Radial Basis Function Neural Network are proven to be able to detect the magnitude and the location of leakage with the 98 % accurate prediction result of the whole pipeline system. The next step is creating pressure monitoring equipment on-line to replace the pressure data from the EPANET to the real data, thus the pressure at each junction can be monitored in real time. And by applying the method of RBF-NN, magnitude and location of leakage can be known.

Full Text

Title: Local scour analysis study to hexagonal pillar by using shape curtain rectangular with wedge shape curve (RWWSC)

#### Author (s): Nenny, Muh. Saleh Pallu, M. Arsyad Thaha dan Farouk Maricar

Threats to safety beneath the bridge structure often come on stream dynamics, especially the Abstract: dynamics of the river bed around the foundation and pillar of the bridge. The degradation riverbed and local scour around bridge pillar foundations often a major factor structural failure under the bridge. The purpose of this study, provide a solution in the form of scouring around the zone damper models pillars of innovative technology and evaluate this further, analyzing the characteristics of the flow and scour around the pillars by using models as well as the influence of the placement of scour silencer silencer models to scour scour depth and distance that occur around pillars. This study uses tract of land with a cross section of the trapezium shape, observations made around the curtain is the flow velocity, depth of scour around the pillar, and deformation of the base around the pillars and curtains. This research is part of a dissertation by the title Scour Reducer Modeling By Using Shape Curtain Rectangular With Wedge Shape Curve (RWWSC) The Pillar Zone and expected results is an overview and analysis of the pattern of flow and scour around a pillar, especially with regard to agradasi and degradation.

Full Text

Title:	Analysis of titanium alloys plastic properties under severe deformation conditions in machining
Author (s):	Alexander I. Khaimovich and Andrey V. Balaykin
Abstract:	In this paper we will cover a method of titanium alloys plastic properties analysis under severe deformation conditions during milling with registration of the cutting force components $F_X$ , $F_Y$ , $F_Z$ in real time using a special stand. The resulting constitutive relations in the form the Johnson-Cook law for stresses and the dependence for the friction coefficient describing the titanium alloy VT9 plastic properties under simulate operating conditions.



www.arpnjournals.com

## INTERACTIVE MAP ROUTES FOR PUBLIC TRANSPORTATION IN SURABAYA RUNNING ON SMARTPHONES AND TABLETS

Djoni H. Setiabudi and Lady Joanne Tjahyana Informatics Department, Petra Christian University, Surabaya, Indonesia E-Mail: <u>djonihs@petra.ac.id</u>

#### ABSTRACT

The public transportation in Surabaya is quite varied, whether bus or minibus (called bemo). But that mass transportation is not interesting for Surabaya citizens to use. One problem is that the information about public transportation is not available completely. Department of Transportation of Surabaya already has a website, but not yet contain complete information on maps and public transportation routes. This study was conducted to address the lack of route information of public transportation in Surabaya by creating an online guide that can be accessed by passengers to get complete information on maps and travel routes for public transportation which is made interactive, simple, accessible and appropriate transport adapted to the conditions in the city of Surabaya. This research will develop the responsive websites that can be used on various types of smartphones and tablets using Android operating systems. Maps and routes are obtained from Department of Transportation of Surabaya. Survey was done by distributing questionnaires to determine the needs of the passengers of public transportation. Maps and route are developed using OpenStreetMap, Ajax, Javascript, XML, OpenLayer, PostgreSQL, PostGIS, Apache and PHP programming language. Passengers simply entering the destination of his journey could be the name of the street or landmarks and public places. The system will automatically choose the alternative route of bemo they should take, including the routes to reach the destination. The information includes the connecting route of bemo if the routes need to be connected by more than one route of bemo. Also the information regarding the price to be paid. From the test results, responsive website can adapt to a wide range of smartphones with a variety of screen sizes, from 3.5 inch to 5 inch smartphones and 7 inch tablets. However, there is a little difficulties for 3.5 inch smartphones to touch the button on the screen because the screen size is too small.

Keywords: routes, maps, public transportation, bemo, responsive website, open street maps, smartphone, tablet, android.

#### INTRODUCTION

Currently one of the mass public transportation in the city of Surabaya is the type of small and medium 1000cc car commonly called bemo with a maximum carrying capacity of 10 persons [1]. Watkins et al in the studies of open source development of mobile transit traveller OneBusAway information systems for King County Metro (KCM) in Seattle suggest that the provision of good information systems for public transport passengers, will increase passenger satisfaction and increase the interest using public transport. [2]. It would be useful to encourage people to switch from the use of private transportation to the public transportation.

Furthermore, based on the observation of the initial research, there are some Android applications of TransJakarta Busway public transportation in Jakarta. Among them is Komutta which has the highest rating is 4.6 out of 1, 263 voters and has been downloaded by more than 50,000 times in the Google Play Store (http://play.google.com). But all the applications that have been created can only be running on one operating system, for example that can be used on Android can not be used in iOS, Blackberry and Windows Mobile. Conversely the one that running on Blackberry, can not be used in the others operating system.

As a result, not all smartphone users can take advantage of software applications that have been created. This is because initially all of the applications has been developed using native app and not with the hybrid app [3]. As a result, if an application is already developed as an Android native app, then to make it available as BlackBerry native app, the developer must re-develop the app from the beginning , because of the different programming languages that are used to develop native apps for different operating systems. If initially the applications are developed using hybrid technology to produce cross-platform app, for example for Android, then developed for Blackberry, only very minor and simple changes need to be done. The idea of implementing hybrid app could be seen in the diagram at Figure-1.

Head of IDC Operations of Indonesia, Sudev Bangah argued that many smartphones with varying price will be affordable for smartphone users who are on the middle class customers [4].

Setiabudi, Rostianingsih and Tjahyana [5] have conducted research for creating tourism guide web based application for Malang Tourism Department, Indonesia. The research was focused on providing tourism map that developed using Google Map API version 3. Thus, the map functionalities depend entirely on Google Map API functions in that version, whereas Google Map API could be altered or upgraded to the latest version in the future without compromising with the previous versions. In result, major changes should be made to adjust with the latest version of Google Map API. Moreover, the web application was only compatible for desktop users, because the layout was not created using responsive web design template. Therefore, it was not usable for mobile viewers.



#### www.arpnjournals.com

Based on the fact that market share is issued by IDC Indonesia, to increase the satisfaction of bemo passengers in Surabaya, this research will develop a responsive website that can be used from browser of various operating systems (iOS, Android, BlackBerry, and Windows Mobile) for trip planning using bemo in Surabaya using OpenStreetMaps.

Those websites and applications will help the passengers planning their trips based on routes, timetables, and costs. The website created will use a responsive layout that can accommodate all types of browsers and screen sizes ranging from desktops to smartphones [6].

As shown in Figure-1 the time can be shortened and costs can be saved, because after developing a web based application in the form of responsive website, furthermore it become native apps using phonegap which can then be distributed through the app store for each mobile operating system.

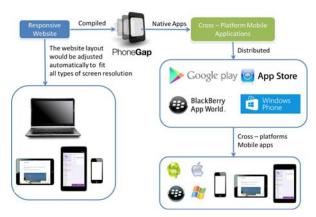


Figure-1. Block diagram of the system.

The responsive website will provide information about route guide and timetable of public transportation in Surabaya. The information will be equipped with a search feature and a trip planning using public transportation simply by entering the origin and destination specified by the passengers. Both the origin and destination can be either a street name or landmark name and public place such as bemo stations, parks, rivers, shops, schools, and others.

The planning features will use a multimodal transport network that takes into account some factors such as multimodal routes, timetables, and costs to provide recommendations for the route optimized. This feature will guide the passengers to the nearest public transportation station, by giving the order of public transportation they should take, to arrive at the nearest public transport to the destination. This feature will also be equipped with an estimation of their costs for the service.

Furthermore, in this paper will be discussed the steps of this research, which starts from the survey to Department of Transportation of Surabaya to get information about all of the routes of bemo in Surabaya, then distribute the questionnaires to passangers of bemo, followed by the design of the algorithm to create the route from the current position of the passanger to destination and ending with the testing of the software that was develop to to find out the results.

#### **RESEARCH METHODOLOGY**

The method used in this research can be seen in Figure 2. First step includes a survey of the timetables of public transportation, the cost of travel, location of public places.

The second step is a survey to determine the needs of passengers on public transportation includes information about features (maps, routes, cost, etc.), operating systems, smartphone brand. The third step is the design of application, by making flowcharts, interface and database design. The fourth step as seen in Figure 2 includes designing of journey planner module that consists of a multimodal factor, determining the adoptive node passed by bemo, the integration of these points by using the OpenStreetMaps API [7][8] and creating a journey planner.

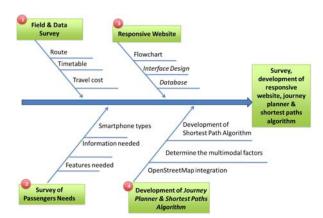


Figure-2. Fishbone diagram of research methodology.

Determination factor for designing of multimodal transport network will consist of the route, timetable, travel expenses, as well as landmarks and known public places. The points passed by public transportation, can be the name of the street or landmarks and places known by passengers. The integration of points on the database and OpenStreetMap API, be accompanied by the calculation of the distance between the point and the line of the route. On the second step, the purpose of the survey is to find out the needs of the passengers. it has been collected samples from 100 respondents. Respondents stated that the route information is not enough and seen less satisfying.

Currently the route information is obtained directly from the driver of bemo (by 46%). The information of bemo transport routes is rarely available from a website. This makes the basis of this research that is the required accessible route information through information technology devices such as website or smartphones. From a range of different communication

#### www.arpnjournals.com

tools used by the respondents as seen on Table-1, 98% had a smarphone and tablet while only 2% using regular phones.

Table-1. Communication devices.

Phone Type	Frequency	Percent	Valid Percent	Cumulative Percent
HP biasa	2	2.0	2.0	2.0
Smartphone	75	75.0	75.0	77.0
tablet	12	12.0	12.0	89.0
iphone	5	5.0	5.0	94.0
iPad	6	6.0	6.0	100.0
Total	100	100.0	100.0	

It strongly supported the plan to provide the route information through a smartphone. Brand communication tools commonly used by respondents is Samsung of 30% and Android-based operations systems of 77%.

The screen types on a smartphone mostly is touchscreen (73%) compared with the keypad is only 27%. The screen size of the smartphone mostly is 4 inch by 55%, the 5-6 inch size by as much as 24% and 21% of tablets. It shown on Table-2.

Screen Size	Frequency	Percent	Valid Percent	Cumulative Percent
3 "	26	26.0	26.0	26.0
4 "	29	29.0	29.0	55.0
5 "	15	15.0	15.0	70.0
6 "	9	9.0	9.0	79.0
7 "	14	14.0	14.0	93.0
8 "	7	7.0	7.0	100.0
Total	100	100.0	100.0	

Table-2. Screen size.

The needs to get the expected route information exists on the smartphone application is very high, amounting to 92%.

From a wide range of features that are desired by the respondents, the most demand feature is the route as much as 63%. Followed by feature of landmark or public facilities amounting to 61%, features of the estimate costs by 50%, and features of alternative route by 48%.

From the samples data, respondents have devices with various screen size. In order that the application can works on devices with various screen, some library codes are available. But that library codes may lower the performance for low class of devices.

The majority of respondents are using smartphone having the size mostly 4 inch, and in general the smartphones in that size have low performance specification. Mostly the specifications are only suitable for chat, communications, email, and low requirement games. For that reason, the application have to be modified so it can also opened on all device with low specification. Because of the library codes could not be used for the application, it has to be replaced by using basic JavaScript, html, css, and php codes. In addition, mostly the people who will using this application is not a person who has knowledge of a computer system, so that a simple design is the best.

The design of the client system shown in flowchart on Figure-3. Firstly, the users must choose what they want to do, wheter want to look all ROUTE routes or directly get the direction. If they choose see all ROUTE routes, it will be shown all list of route of bemo nearby their current position. Furthermore they have to pick one from the list to see the route on the map. After the user selects one of the routes (LYN) to watch on the map then the server will process the street name passed in the route which would then be converted into OpenStreetMap and the end result will appear as a map that shows the path through all the way from LYN selected.

But if they want to get the direction to their destination, then they must choose one point of interest available in the server database. Another screen will be shown to the user where the user is required to enter the name of a place you want to target. After that name will be used as a keyword to display a list of points of interest that exist on the server. After that, the user must select one of the points of interest to be used as a destination point to go.

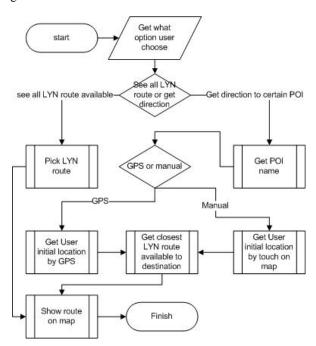


Figure-3. Flowchart of the client system.

Once the user has selected the place to go then the application will search for the user's position now. To search for the current user position using the application in two ways, namely by GPS or selecting a starting location in the map view. If the user's mobile phone has the ability to use GPS then the application will use GPS to set the current user location, but if the phone user does not have

## R.

#### www.arpnjournals.com

GPS capability, the user can directly specify the location on the map, simply displayed.

Once the application has a current user position and the position the user's destination, the applications have had a two-point that can be connected. So both positions will be sent to the server. For the first calculation, the server will look the routes closest to the user's position. Now the route will then be included as the first track to the next route connected with another route that would eventually get to the point of interest.

The closest route found by comparing the distance between user initial location and all route available using haversine formula. In this research, the haversine formula is used to calculate the shortest distance form the initial position of the passanger of bemo to reach the final destination of the passanger.

Haversine formula is used to calculate the shortest distance between two points on the spherical surface of the latitude and longitude of the points. Although the earth ellipsoid-shaped and not round like a ball completely, haversine formula can still be used [9].

$$\begin{split} \Delta lon &= longitude2 - longitude1\\ \Delta lat &= latitude2 - latitude1\\ a &= (\sin (\Delta lat/2))^2 + \cos (lat2) \times \cos (lat2)\\ &\times (\sin (\Delta lon/2))^2\\ c &= 2 \times \tan^{-1} (\sqrt{a}/\sqrt{1-a})\\ d &= R \times c \end{split}$$

Where: d= distance in kilometers R=6371 (earth radius in kilometers)

Since the target users of this research using a variety of screen sizes and devices, the design concept using Responsive Web Design[6], by using a measurement of the percentage instead of using pixels, so the size of the components can both adapt to a wide range of screens and devices types. For digital maps is used data from OpenStreetMaps [10] placed on the server itself, so it is easier to modify if there is a street name that is considered not true, while the retrieval of data from the server by the client supported by OpenLayers javascript library that can be displayed on the user's screen. The OpenStreetMaps system architecture is based on a distributed model consisting of a PostgreSOL database backend with a middle tier, called API 0.6, developed in Ruby on Rails. Large data imports and exports can be accomplished via a direct load with a tool called osmosis [11].

#### EXPERIMENTAL RESULTS

From the survey that has been done, there are 68 routes of bemo in Surabaya which are coded with letters for example: C, D, BM. The number of bemo terminals in Surabaya is 4 main terminals, and several sub-terminals. For example the route of BM is: the depart route: Terminal Bratang - Jl. Nginden Kota - Jl. Manyar - Jl. Raya Nginden - Jl. Prapen - Jl. Raya Jemur Sari - Jl.

Tenggilis Tengah - Jl. Raya Tenggilis - Jl. Tenggilis Mulya - Jl. Kendangsari Gg. Lebar - Jl. Raya Kendangsari Industri - Jl. Rungkut Industri - Jl. Raya Kutisari - Jl. Kutisari Utara - Jl. Kutisari Selatan - Jl. Siwalan Kerto Timur - Jl. Siwalan Kerto - Jl. Jend. A. Yani - Jl. Gayungan PTT - Jl. Gayung Sari - Jl. Gayung Sari Barat - Jl. Wisma Pagesangan - Jl. Menanggal Utara -Terminal Perumnas Menanggal (Final destination). The distance is 17, 7 km. The return route: Terminal Perumnas Menanggal - Jl. Menanggal Utara - Jl. Wisma Pagesangan - Jl. Gayungsari Barat - Jl. Gayungsari - Jl. Gayungan PTT - Jl. Jend. A. Yani - Jl. Siwalan Kerto - Jl. Siwalan Kerto Timur - Jl. Kutisari Selatan - Jl. Kutisari Utara - Jl. Kendangsari Industri - Jl. Kendangsari Gg. Lebar - Jl. Tenggilis Mulva - Jl. Rava Tenggilis - Jl. Tenggilis Tengah - Jl. Raya Jemur Sari - Jl. Raya Prapen - Jl. Barata Jaya - Jl. Manyar - Jl. Nginden Kota - Terminal Bratang (Final destination). The distance is 17, 6 km.

The testing of the responsive website was done using two devices, those are 3.5 inch smartphone and 7 inch tablet. At first time the website was accessed, it will display the screen like in Figure-4. There are two options to choose, there are 'Search bemo routes to destination' and 'See all existing route of bemo'.



Figure-4. Two options to choose.



Figure-5. Alternative of bemo routes.

If the user selects the option 'See all the existing route of bemo', then the screen shows as in Figure-5. If the

#### www.arpnjournals.com

user enters a particular letter or word and press the 'ok' then it will display a maximum of 5 routes containing these words or letters entered by the user. If user press one of the available button from the options then the application will bring up a page with a map of the selected route route like in Figure-6.



Figure-6. Maproute of one Route of Bemo.

	MALL	
	LOKASI	₽
+	ARTHA MALL	
	GADING MALL	
	GALAXY MALL	
	SURABAYA MALL	2
	HI TECH MALL	

Figure-7. 5 Point of interest.

If on the Figure-4 the user selects option 'Find route to the destination' screen will display as shown in Figure-7. If the user enters a particular word (i.e. MALL) and pressing the 'ok' button then it will display a maximum of 5 points interest containing a word entered by the user. Once the user selects one of the existing points of interest, then it will be displayed as in Figure-8.



Figure-8. Options automatically or manual.

Here the user is prompted to choose whether he want to select the starting location by GPS or selecting the starting location on the map using touchscreen. Once the initial location has been determined it will appear the route to be passed and the estimated costs to be paid as in Figure-9.

iaya : Rp	. 14.000	_
LYN A I Iungan	di Jalan	
igga tar	ida.	
	di Jalan	
igga tuj	uan.	
	Iungan In LYN A ngga tar nya. Bia C LYN B ( ri In LYN E ngga tuj Rp. 6.00	ilungan In LYN A, jalan Ingga tanda Inya. Biaya: Rp. K LYN B di jalan

Figure-9. Information of routes.

On Figure-9 it was shown that the user originally was on the Nyamplungan Street and the user wants to travel to Ambengan Street. The first time the user is asked to go by Route A bemo. On the way he should go down from the Route A bemo on Tambaksari Street and walk to Kapasari Street to ride on Route B bemo. Next he has to go down of Route B on Tambaksari Street and walking to the destination on Ambengan Street.

When users want to see the resulting route they can press on the 'view map' button then it will appear the display as of Figure-10 on smartphone and Figure-11 on tablet.

#### CONCLUSIONS

Based on the experimental result, it proofs that the website of this research can be used to give the information of routes, maps, varying type of route of bemo using any size of smartphones and tablets without any difficulties. The display always be adjusted to the screen size of the browser. For 3.5 inch smartphones, there is a



#### www.arpnjournals.com

little difficulties to touch the button because the screen size is too small.



Figure-10. The routes generated on the map (on smartphone).

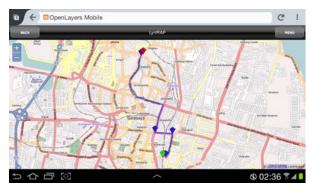


Figure-11. The routes generated on the map (On tablet).

#### ACKNOWLEGEMENT

This research can be conducted and accomplished by the grants from the Directorate General of Higher Education Indonesia (DIKTI) using the scheme of "Penelitian Hibah Bersaing 2014". We would like to thanks also to The Centre of Research of Petra Christian University as their assistance to manage the grants.

#### REFERENCES

- [1] Angkutan Massal 'Sekarat'. 2013. http://www.surabayapost.co.id/?mnu=berita&act=vie w&id=0b8729fc9c2f434ea5ffb8252a78680c&jenis=b 706835de79a2b4e80506f582af3676a. Accessed April 2013
- [2] K. Watkins, B. Ferris, A. Borning, S. Rutherford, and D. Layton. 2011. Where is My Bus? Impact of mobile real-time information on the perceived and actual wait time of transit riders. In Transportation Research Part A 45. 839-848.
- [3] M. Kor and E. Oksma Native, HTML5, or Hybrid: Understanding Your Mobile Application Development Options.

http://wiki.developerforce.com/page/Native,\_HTML5, \_or\_Hybrid:\_Understanding\_Your\_Mobile\_Applicati on Development Options. April 2013

- [4] M. Grazella. Android to remain champ, Windows to pick up steam in 2013. http://www.thejakartapost.com/news/2013/01/05/andr oid-remain-champ-windows-pick-steam-2013.html. April 2013
- [5] Setiabudi, Djoni H., Rostianingsih, Silvia and Tjahyana, Lady Joanne. 2014. Sistem Informasi Geografis Dengan Fitur Peta Dan Rute Perjalanan Studi Kasus Di Kabupaten Malang.Konferensi Nasional Sistem Informasi 2014.
- [6] S.Pastore.2012. The Role of Open Web Standards for Website Development Adhering to the One Web Vision. In International Journal of Engineering and Technology, 2(11).
- [7] S Chilton. 2009. Crowdsourcing is radically changing the geodata landscape: case study of OpenStreetMaphttp://raptor1.bizlab.mtsu.edu/S-Drive/DMORRELL/Mgmt%204990/Crowdsourcing/2 2\_6.pdf, accessed 3 July 2014.
- [8] AAther. 2009. A Quality Analysis of OpenStreetMap Dataftp://s-shejunco.cits.rncan.gc.ca/pub/cartonat/Reference/VGI/Di ssertation-OpenStreepMap-Quality-Aather-2009.pdf, accessed 3 July 2014.
- [9] P. Ratsameethammawong and M.L.Kulthon Kasemsan. 2010. Mobile Phone Location Tracking by The Combination of GPS, WiFi and Cell Location Technology. Communications of the IBIMA Vol 2010.
- [10] M Haklay and Patrick Weber. 2008. OpenStreetMap : User-generated street maps. Pervasive Computing. pp 13.
- [11] Wolf, Eric B, Matthews, Greg D. and McNinch, Kevin. 2010. OpenStreetMap Collaborative Prototype, Phase 1 : U.S. Geological Survey Open File Report 2011-1136