

Dr. Lai Khin Wee, Universiti Malaya, Malaysia
Asst. Prof. Dr. Makram A. Fakhri, University of Technology, Irag
Mark S. Hooper, IEEE Consultants' Network of Silicon Valley, United States
Dr. Paolo Crippa, Universita'Politecnica delle Marche, Italy
Dr. Qammer Hussain Abbasi, University of Glasgow, United Kingdom
Dr. Saleem Abdullah, Abdul Wali Khan University Mardan, Pakistan
Dr. Santhanakrishnan V. R. Anand, New York Institute of Technology, United States
<u>Dr. Sudhanshu Tyagi</u> , Thapar Institute of Engineering and Technology, India
<u>Dr. Winai Jaikla</u> , King Mongkut's Institute of Technology Ladkrabang, Thailand

TELKOMNIKA Telecommunication, Computing, Electronics and Control ISSN: 1693-6930, e-ISSN: 2302-9293 Universitas Ahmad Dahlan, 4th Campus Jl. Ringroad Selatan, Kragilan, Tamanan, Banguntapan, Bantul, Yogyakarta, Indonesia 55191 Phone: +62 (274) 563515, 511830, 379418, 371120 ext. 4902, Fax: +62 274 564604

02723765

View TELKOMNIKA Stats

UAF



HOME ABOUT LOGIN REGISTER SEARCH CURRENT ARCH	IVES	USER
Home > Archives > Vol 18, No 2	Username Password	
Vol 18, No 2	Remo	ember me
April 2020	Login	
DOI: http://dx.doi.org/10.12928/telkomnika.v18i2		MPLAT
Table of Contents		П
Outage and throughput performance of cognitive radio based power domain	PDF	
based multiple access Dinh-Thuan Do, Chi-Bao Le	579-586	
Enabling relay selection in non-orthogonal multiple access networks: direct	ONLINE	SUBMI
and relaying mode	PDF	
Dinh-Thuan Do, Minh-Sang V. Nguyen	587-594 Subn	nit Pap
Compact reconfigurable DIFA antenna for wireless applications	PDF	
Compact reconfigurable PIFA antenna for wireless applications Abdullah Ali Jabber, Ali Khalid Jassim, Raad Hamdan Thaher	595-602	
An optimum dynamic priority-based call admission control scheme for	PDF QUI	CK LIN
universal mobile telecommunications system Anike Uchenna, Ajibo Chinenye Augustine, Chinaeke-Ogbuka Ifeanyi Maryrose, Odo Chinadu Matthew, Amaka Manabi Deuvalar, Ani Camara, Chinaeke-Ogbuka Ifeanyi Maryrose, Odo	603-612 • Auth	or Guidel orial Boar
Chinedu Matthew, Amoke Amobi Douglas, Ani Cosmas	Revie Onli	ewers ne Subm
Dynamic multiagent method to avoid duplicated information at intersections in VANETs	Inde	racting ar xing us: Add r
Mohammed I. Habelalmateen, A. H. Abbas, L. Audah, N. A. M. Alduais	613-621 docu	ment cation Et
		or Statisti
A compact UWB monopole antenna with penta band notched characteristics Majed O. Al-Dwairi, Amjad Y. Hindi, Mohamed S. Soliman, Mohammad F. Aljafari	622-630 IOURN	AL CON
Development of triangular array eight patches antennas for circularly-	PDF Search	
polarized synthetic aperture radar sensor Muhammad Fauzan Edy Purnomo, Vita Kusumasari, Edi Supriana, Rusmi Ambarwati, Akio	631-639 Search So	
Kitagawa	All	✓
Integration of IoT and chatbot for aquaculture with natural language processing	PDF	
M. Udin Harun Al-Rasyid, Sritrusta Sukaridhoto, Muhammad Iskandar Dzulqornain, Ahmad Rifai	640-648 Browse • By Is	
	By A By T Othe	
A performance of radio frequency and signal strength of LoRa with BME280 sensor	PDF	Journal
Puput Dani Prasetyo Adi, Akio Kitagawa	649-660	
Patterns of sidemount four-bay FM antenna system	PDF	
Gerino Mappatao	661-668	
	PDF	
Failed handoffs in collaborative Wi-Fi networks		
Cesar Hernandez, Diego Giral, C. Salgado	669-675	
Technology readiness and usability of office automation system in suburban areas	PDF	
Dwi Yuniarto, A'ang Subiyakto, Aedah Abd. Rahman	676-684	
	PDF	
A new multi-level key block cypher based on the Blowfish algorithm Suhad Muhajer Kareem, Abdul Monem S. Rahma	685-694	
New approach to the identification of the easy expression recognition system by robust techniques (SIFT, PCA-SIFT, ASIFT and SURF)	PDF	
Ahmed Chater, Abdelali Lasfar	695-704	
Renchmark and comparison between hyperforders and MCCO	PDF	
Benchmark and comparison between hyperledger and MySQL Onno W. Purbo, Sriyanto Sriyanto, Suhendro Suhendro, Rz Abd. Aziz, Riko Herwanto	705-715	
	<u>PDF</u>	

Plant species identification based on leaf venation features using SVM Agus Ambarwari, Qadhli Jafar Adrian, Yeni Herdiyeni, Irman Hermadi	726-732
· · · · · · · · · · · · · · · · · · ·	
Face recognition based on curvelets, invariant moments features and SVM Mohammed Talal Ghazal, Karam Abdullah	<u>PDF</u> 733-739
Feature extraction of Jabon (Anthocephalus sp) leaf disease using discrete wavelet transform	PDF
Felliks Feiters Tampinongkol, Yeni Herdiyeni, Elis Nina Herliyana	740-751
Sentiment analysis by deep learning approaches	<u>PDF</u>
Sreevidya P., O. V. Ramana Murthy, S. Veni	752-760
A robust method for VR-based hand gesture recognition using density-based CNN Liliana Liliana, Ji-Hun Chae, Joon-Jae Lee, Byung-Gook Lee	<u>PDF</u> 761-769
Combined scaled manhattan distance and mean of horner's rules for keystroke dynamic authentication	<u>PDF</u>
Didih Rizki Chandranegara, Hardianto Wibowo, Agus Eko Minarno	770-775
	PDF
PSO optimization on backpropagation for fish catch production prediction Yuslena Sari, Eka Setya Wijaya, Andreyan Rizky Baskara, Rico Silas Dwi Kasanda	776-782
Genomic repeats detection using Boyer-Moore algorithm on Apache Spark Streaming	<u>PDF</u>
Lala Septem Riza, Farhan Dhiyaa Pratama, Erna Piantari, Mahmoud Fahsi	783-791
Indoor positioning system using BLE beacon to improve knowledge about museum visitors	<u>PDF</u>
Andreas Handojo, Tanti Octavia, Resmana Lim, Jonathan Kurnia Anggita	792 - 798
Hoax classification and sentiment analysis of Indonesian news using Naive Bayes optimization	<u>PDF</u>
Heru Agus Santoso, Eko Hari Rachmawanto, Adhitya Nugraha, Akbar Aji Nugroho, De Rosal Ignatius Moses Setiadi, Ruri Suko Basuki	799-806
Evaluation of deep neural network architectures in the identification of bone fissures	<u>PDF</u>
Fredy Martinez, César Hernández, Fernando Martínez	807-814
Comparing random forest and support vector machines for breast cancer classification	<u>PDF</u>
Chelvian Aroef, Yuda Rivan, Zuherman Rustam	815-821
HAR-MI method for multi-class imbalanced datasets	<u>PDF</u>
H. Hartono, Yeni Risyani, Erianto Ongko, Dahlan Abdullah	822-829
Single object detection to support requirements modeling using faster R-CNN	<u>PDF</u>
Nathanael Gilbert, Andre Rusli	830-838
Bershca: bringing chatbot into hotel industry in Indonesia	<u>PDF</u>
Dennis Gunawan, Farica Perdana Putri, Hira Meidia	839-845
MILA: Low-cost BCI framework for acquiring EEG data with IoT	PDF
Rolly Maulana Awangga, Syafrial Fachri Pane, Dzikri Ahmad Ghifari, Tri Angga Dio Simamora, Mochamad Yusuf Asyhari	846-852
Benchmarking level interactivity of Indonesia government university websites	<u>PDF</u>
Nurdin Nurdin, Zana Chobita Aratusa	853-859
Readiness measurement of IT implementation in Higher Education Institutions in Indonesia	<u>PDF</u>
Mohamad Irfan, Syopiansyah Jaya Putra	860-869
Multicore development environment for embedded processor in arduino IDE	<u>PDF</u>
Stefanus Kurniawan, Dareen K. Halim, Dicky H., Tang C. M.	870-878
Fisher-Yates and fuzzy Sugeno in game for children with special needs Diena Rauda Ramdania, Mohamad Irfan, Salma Nuralisa Habsah, Cepy Slamet, Wisnu Uriawan, Khaerul Manaf	<u>PDF</u> 879-889
User stories collection via interactive chatbot to support requirements	<u>PDF</u>
gathering Ferliana Dwitama, Andre Rusli	890-898
P-D controller computer vision and robotics integration based for student's programming comprehension improvement	PDF
Nova Eka Budiyanta, Catherine Olivia Sereati, Lukas Lukas	899-906
The prediction of mobile data traffic based on the ARIMA model and disruptive formula in industry 4.0: A case study in Jakarta, Indonesia	<u>PDF</u>

Ajib Setyo Arifin, Muhammad Idham Habibie	907-918
Brain computer interface based smart keyboard using neurosky mindwave headset	PDF
Thair A. Salih, Yasir M. Abdal	919-927
Qualitative assessment of image enhancement algorithms for mammograms based on minimum EDV	<u>PDF</u>
Mazin N. Farhan, Mohammed G. Ayoub, Hassan M. Qassim, Abdulrahman K. Eesee	928-935
Artifact elimination in ECG signal using wavelet transform Thanh-Nghia Nguyen, Thanh-Hai Nguyen, Van-Thuyen Ngo	<u>PDF</u> 936-944
mann Nyna Nguyen, mann na Nguyen, van muyen Ngo	530-544
Glasses for the blind using ping ultrasonic, ATMEGA8535 and ISD25120 Hartono Siswono, Widyastuti Widyastuti	<u>PDF</u> 945-952
Low-cost and open-source anthropomorphic prosthetics hand using linear actuators	<u>PDF</u>
Triwiyanto Triwiyanto, I Putu Alit Pawana, Torib Hamzah, Sari Luthfiyah	953-960
Various and multilevel of wavelet transform for classification misalignment on induction motor with quadratic discriminant analysis	<u>PDF</u>
Pressa Perdana Surya Saputra, Misbah Misbah, Hendra Ariwinarno, F. D. Murdianto Water bath sonicator integrated with PID-based temperature controller for	961-969
flavonoid extraction Zainul Abidin, M. Aziz Muslim, Muhammad Mugorrobin, Warsito Warsito	<u>PDF</u> 970-976
Three-level modified sine wave inverter equipped with online temperature	PDE
monitoring system Suroso Suroso, Ahmad Khafidz, Winasis Winasis, Hari Siswantoro	977-984
An improved electricity efficiency method based on microcontroller and IoT	PDF
with infrared sensor Arif Ainur Rafiq, Sugeng Dwi Riyanto, Ratna Wardani	985-993
An optimal control for complete synchronization of 4D Rabinovich	PDF
hyperchaotic systems Shaymaa Y. Al-Hayali, Saad Fawzi Al-Azzawi	994-1000
PID controller for microsatellite yaw-axis attitude control system using ITAE method	PDF
Ajiboye A. T., Popoola J. O., Oniyide O., Ayinla S. L.	1001-1011
Projective and hybrid projective synchronization of 4-D hyperchaotic system via nonlinear controller strategy Zaidoon Sh. Al-Talib, Saad Fawzi Al-Azzawi	<u>PDF</u> 1012-1020
	1012 1020
Joint control of a robotic arm using particle swarm optimization based H2/H∞ robust control on arduino Petrus Sutyasadi, Martinus Bagus Wicaksono	<u>PDF</u> 1021-1029
-	PDF
Scheme for motion estimation based on adaptive fuzzy neural network Fredy Martinez, Cristian Penagos, Luis Pacheco	1030-1037
Mobile-based monitoring system for an automatic cat feeder using Raspberry	PDF
Pi Nenny Anggraini, Dzul Fadli Rahman, Luh Kesuma Wardhani, Nashrul Hakiem	1038-1046
Controlling a knee CPM machine using PID and iterative learning control algorithm	PDF
Dechrit Maneetham, Petrus Sutyasadi	1047-1053
Combined ILC and PI regulator for wastewater treatment plants	PDF
Lanh Van Nguyen, Nam Van Bach, Hai Trung Do, Minh Tuan Nguyen	1054-1061
Rogowski coil sensor in the digitization process to detect partial discharge Eka Putra Waldi, Asri Indah Lestari, Rudy Fernandez, Syaifa Mulyadi, Yoshinobu Murakami, Naohiro Hozumi	<u>PDF</u> 1062-1071
Physical security with power beacon assisted in half-duplex relaying networks over Rayleigh fading channel: performance analysis	PDF
Phu Tran Tin, Duy-Hung Ha, Luu Gia Thien, Tran Thanh Trang	1072-1078
Robust audio watermarking based on transform domain and SVD with compressive sampling framework	PDF
Ledya Novamizanti, Gelar Budiman, Elsa Nur Fitri Astuti Short-term photovoltaics power forecasting using Jordan recurrent neural	1079-1088
Aji Akbar Firdaus, Riky Tri Yunardi, Eva Inaiyah Agustin, Tesa Eranti Putri, Dimas Okky	<u>PDF</u> 1089-1094
Ånggriawan	1089-1094 PDF
DWT-SMM-based audio steganography with RSA encryption and compressive	

Vol 18, No 2

Fikri Adhanadi, Ledya Novamizanti, Gelar Budiman	1095-1104
Matching algorithm performance analysis for autocalibration method of stereo vision	<u>PD</u> F
Raden Arief Setyawan, Rudy Soenoko, Moch Agus Choiron, Panca Mudjirahardjo	1105-1112
MPPT control of PV array based on PSO and adaptive controller	PDF
Totok Winarno, Lucky Nindya Palupi, Agus Pracoyo, Lunde Ardhenta	1113-1121
Adaptive threshold for moving objects detection using gaussian mixture model	PDF
Moch Arief Soeleman, Aris Nurhindarto, Muslih Muslih, Karis W., Muljono Muljono, Farikh Al Zami, R. Anggi Pramunendar	1122-1129
Fuzzy transform for high-resolution satellite images compression	PDF
Donna Monica, Ayom Widipaminto	1130-1136

TELKOMNIKA Telecommunication, Computing, Electronics and Control ISSN: 1693-6930, e-ISSN: 2302-9293 Universitas Ahmad Dahlan, 4th Campus Jl. Ringroad Selatan, Kragilan, Tamanan, Banguntapan, Bantul, Yogyakarta, Indonesia 55191 Phone: +62 (274) 563515, 511830, 379418, 371120 ext. 4902, Fax: +62 274 564604

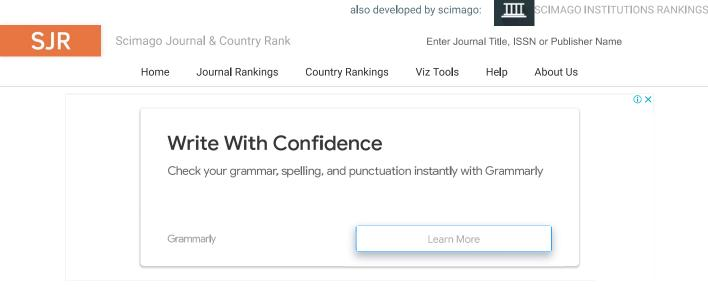
02723760

View TELKOMNIKA Stats

9/21/21.	12.55	РM
9/Z1/Z1,	12.00	

Telkomnika

SCIMAGO INSTITUTIONS RANKINGS



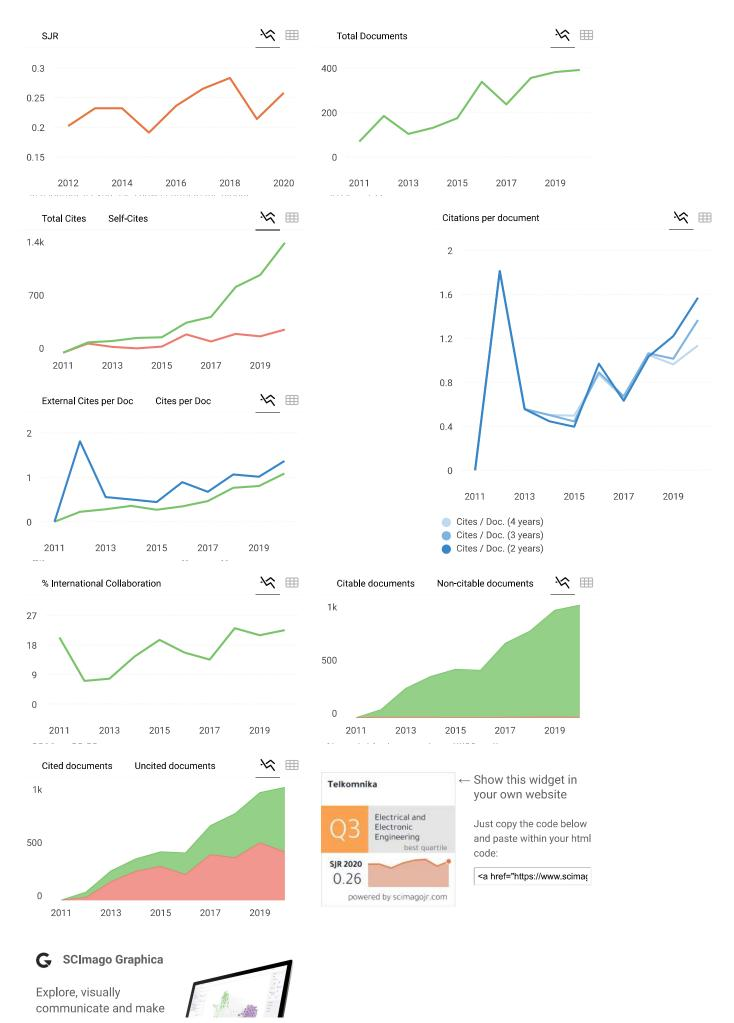
Telkomnika 8

COUNTRY	SUBJECT AREA AND CATEGORY	PUBLISHER	H-INDEX
Indonesia Universities and research institutions in Indonesia	Engineering Electrical and Electronic Engineering	Institute of Advanced Engineering and Science (IAES)	23
PUBLICATION TYPE	ISSN	COVERAGE	INFORMATION
Journals	16936930, 2087278X	2011-2020	Homepage How to publish in this journal
			telkomnika@uad .ac.id



(i) X

SCOPE



https://www.scimagojr.com/journalsearch.php?q=21100256101&tip=sid&clean=0



瓮

Document details - Indoor positioning system using BLE beacon to improve knowledge about museum visitors

1 of 1

→ Export 🗷 Download More... >

Telkomnika (Telecommunication Computing Electronics and Control)

Volume 18, Issue 2, 1 April 2020, Pages 792-798

Indoor positioning system using BLE beacon to improve knowledge about museum visitors(Article)(Open Access)

Handojo, A., Octavia, T., Lim, R., Anggita, J.K. 으

^aInformatics Department, Faculty of Industrial Engineering, Petra Christian University, Indonesia ^bIndustrial Engineering Department, Faculty of Industrial Engineering, Petra Christian University, Indonesia ^cElectrical Engineering Department, Faculty of Industrial Engineering, Petra Christian University, Indonesia

Abstract

Generally, a museum has many locations and artifacts collection that display for visitors. Museum manager often have difficulty in obtaining information on visitors behavior such as, is there are particular locations/artifacts in the museum that are frequently/rarely visit by museum visitors, how long visitors spend their time in particular locations/artifacts, etc. The purpose of this study is try to build a suitable system in order to improve knowledge about the behavior of museum visitors by identifying the position of visitors in the museum. This study uses Bluetooth Low Energy (BLE) Beacon that place around the museum. The visitor mobile phone will detect BLE beacon signal, then the mobile phone application will calculated the visitor's mobile phone position using the signal strength from the BLE beacons that are detected. The application then sends it to the computer server to display it in as museum visitor heat map. From this information, the museum manager could find out the visitors behavior movement and know which areas/artifacts that frequently/rarely visit by museum visitors. According to distance error testing which compare real location and position of the calculation, it is show that the average of distance error is around 140 cm. So, it can be concluded that the information obtained is sufficient enough to represent the position of museum visitors. © 2019 Universitas Ahmad Dahlan. All rights reserved.

SciVal Topic Prominence

Topic: Indoor Positioning Systems | Received Signal Strength | Wi-Fi

Prominence percentile: 99.559 Author keywords	0	
(Bluetooth low energy) (Indoor positioning Funding details	system) (Mobile phone) (Museum) (Visitor experience)	
Funding sponsor	Funding number	Acronym
	002/SP2H/P/K7/KM/2019	

Funding text

This research was supported by Indonesia Directorate Research and Technology of Higher Education under grant 002/SP2H/P/K7/KM/2019. This research also support by Petra Christian University Mobile Computing Research Group.

ISSN: 16936930 Source Type: Journal Original language: English DOI: 10.12928/TELKOMNIKA.v18i2.14886 Document Type: Article Publisher: Universitas Ahmad Dahlan

Cited by 0 documents

Inform me when	n this document
is cited in Scopu	is:
Set citation	Set citation

alert >	feed >

Related documents

Find more related documents in Scopus based on:

Authors > Keywords >

A Handojo, A.; Informatics Department, Petra Christian University, Siwalankerto, Surabaya, East Java, Indonesia;

© Copyright 2020 Elsevier B.V., All rights reserved.

What is Scopus Content coverage Scopus blog Scopus API Privacy matters

Language

日本語に切り替える 切換到简体中文 切換到繁體中文 Русский язык

Customer Service

Help Contact us

ELSEVIER

Terms and conditions a Privacy policy a

Copyright © Elsevier B.V a. All rights reserved. Scopus® is a registered trademark of Elsevier B.V. We use cookies to help provide and enhance our service and tailor content. By continuing, you agree to the use of cookies.

Indoor positioning system using BLE beacon to improve knowledge about museum visitors

Andreas Handojo¹, Tanti Octavia², Resmana Lim³, Jonathan Kurnia Anggita⁴

^{1,4}Informatics Department, Faculty of Industrial Engineering, Petra Christian University, Indonesia
 ²Industrial Engineering Department, Faculty of Industrial Engineering, Petra Christian University, Indonesia
 ³Electrical Engineering Department, Faculty of Industrial Engineering, Petra Christian University, Indonesia

Article Info

Article history:

Received Jul 24, 2019 Revised Jan 16, 2020 Accepted Feb 9, 2020

Keywords:

Bluetooth low energy Indoor positioning system Mobile phone Museum Visitor experience

ABSTRACT

Generally, a museum has many locations and artifacts collection that display for visitors. Museum manager often have difficulty in obtaining information on visitors behavior such as, is there are particular locations/artifacts in the museum that are frequently/rarely visit by museum visitors, how long visitors spend their time in particular locations/artifacts, etc. The purpose of this study is try to build a suitable system in order to improve knowledge about the behavior of museum visitors by identifying the position of visitors in the museum. This study uses Bluetooth Low Energy (BLE) Beacon that place around the museum. The visitor mobile phone will detect BLE beacon signal, then the mobile phone application will calculated the visitor's mobile phone position using the signal strength from the BLE beacons that are detected. The application then sends it to the computer server to display it in as museum visitor heat map. From this information, the museum manager could find out the visitors behavior movement and know which areas/artifacts that frequently/rarely visit by museum visitors. According to distance error testing which compare real location and position of the calculation, it is show that the average of distance error is around 140 cm. So, it can be concluded that the information obtained is sufficient enough to represent the position of museum visitors.

This is an open access article under the <u>CC BY-SA</u> license.



Corresponding Author:

Andreas Handojo, Informatics Department, Faculty of Industrial Engineering, Petra Christian University, Siwalankerto 121-131, Surabaya, East Java, Indonesia. Email: handojo@petra.ac.id

1. INTRODUCTION

Indonesia is a country that has a long history. Starting from the ancient kingdom history, the history of resistance to invaders, the history of fighting for independence, and others. This history left a lot of historic relics such as temples, statues, historic buildings, furnitures, weapons, metal equipment, and others. Most of this relics are located in the museums. Indonesia has approximately 400 museums scattered in various places throughout Indonesia [1]. Seeing the important role of the museum in preserving culture and becoming an educational medium for the future of the nation, the Indonesian government has carried out museums revitalization with the aim of creating attractive museums for visitors in accordance with international museum standards [2]. The government has also organized the "Visit Indonesia Museums" program on seven provinces

in Indonesia with the aim of increasing the public's visit to the museum which is expected to increase people's understanding and love of the nation's history.

In presenting the information, the museum presents historical heritage by using displays and showing media. The layout of historic relics is very important so that it can provide important and interesting information for visitors. Especially considering the number of artifacts in the musuem that can reach thousands items, such as the National Museum Indonesia which has around 141.000 artifacts [3]. The problem that arises is how the museum administrator could find out which area and which artifact that interesting to the visitors. How long the visitors will spend their time to a particular area/artifacts. It's any change that needed to be done to improve visitors experience and interest in their visit to the museum [4].

First objective from this study is to build a museum visitors behavior information by constructing location mapping to provide an analysis which museum area that visit by visitors, how long they spend times in particular locations, which areas and artifacts that favorite to the visitors, etc. This information will displayed on the museum visitor's heat map that displays the visitor movement in particular times and locations. Another objective from this study is to apply Internet of Things (IoT) technology to Indonesia Museums. How to find suitable IoT technology for Indonesian museums. Considering that Indonesia museums consists of a wide variety of objectives, budget size, various display models, the level of museum manager's ability to adopt technology, etc.

To achieve this objectives, this study builds a visitor behaviour mapping using the Indoor Positioning System (IPS) by utilizing Bluetooth Low Energy (BLE) beacons. This BLE signal will be detected by Bluetooth that are already installed on the visitor's mobile phone. This study proposed to use BLE beacons because its size is very small so that it is easy to place on the shelf or museum artifacts without significant interference. BLE beacons also easy to install and only require low energy consumption so they only require a small battery and only need to be replaced in one or two years. BLE beacons also cheap so they can be bought by any level of Indonesia museum (small to large museum budgets). BLE beacons also have a medium range coverage signal so it can cover small to large spaces in the museum.

First, museum visitors are asked to install the museum information application (through Google Playstore) that was made in the previous study [5], through this application visitors can access any information about artifacts in the museum (in text, video, image, audio). After detecting bluetooth signal from BLE beacons, the mobile phone application will calculate the distance of the mobile phone location from each BLE beacon location using the signal strength from each BLE beacon that has been detected. This study use trilateration and kalman filter method [6, 7] to calculate the position of museum visitor. Information about visitor locations is sent to the server as visitor mapping data. The data is then managed as visitor mapping information starting from the location of the visitor at a particular time, the length time that visitor spend in particular location, and the number of visitors in the location.

2. RESEARCH METHOD

Research on the use of technology for tourism development (especially cultural heritage tourism) continues to grow as by Botturi et al. [8] that create mobile games for learning cultural heritage, Meiliana et al. [9] that build mobile smart travelling application on android for Indonesia tourism. Handojo et al. [10] that using mobile phone and GPS features to build interactive game and information city heritage on mobile phone. McGookin [11] that developed a mobile application for cultural heritage. Rolando and Scandiffio [12] that use mobile phone technology, QR code, Geographic Information System (GIS), and Global Positioning Systems (GPS) as interactive tools for tourists visiting various cultural heritage sites in the city. Handojo et al. [13] also used mobile phone and GPS technology to guide tourists in a visit in the city of Surabaya to follow the history of the battle for Indonesian independence.

Several attempts also have been made in order to create an interactive and interesting museum. Chivarov et al. [14] create an interactive presentation using mobile phone to create digital exhibits in the museum. Turan and Keser [15] created museum guide in classical car museum to create interactive information. Some modern museums have used technological tools to create a more attractive museum for visitors. For example, the Smithsonian American Art Museum uses virtual reality to create a virtual experiences for museum visitors [16]. Another example is the Cleveland Museum of Art which uses the augmented reality facility to provide facilities for visitors to enjoy the art offered [17]. From various research and implementation efforts, it can be concluded that it is very important to make museums more interesting, interesting to visit, and interactive information using various types of information technology.

It is a challenge to create a museum that suits the needs of visitors. Therefore, it is very important for the museum manager to be able to know what museum visitors need and what visitors learn while in the museum [18]. It is important for museum manager to find out the needs of their visitors which areas or exhibition that interesting to them [19]. Therefore, this study tries to help museum managers to see which areas

or museum artifacts that have seen by museum visitors, how long visitors spend their time there, etc. This study use Indoor Positioning System Technology to mapping user location on the museum at a certain time.

Research on Indoor Positioning System (IPS) in order to determine user location in a room (indoor) has been developed by many researchers. IPS uses received signal strength indicators (RSSI) that obtained by ultrasonic wave transmitters/beacons. The transmitters/beacons locations usually have been predetermined. Some studies use WiFi (access point), radio frequency identification device (RFID), ultra wideband (UWB), and bluetooth low energy (BLE) as transmitters/beacons. Each equipment has its own specifications. Some devices have a long range such as WiFi which has a distance of 100 meters to 1 kilometer [20, 21]. Some equipment also has short range such as common Bluetooth that have 7-10 meters range and RFID which has a range of only around few centemeters to 1 or 2 meters [22].

Some studies use WiFi as IPS transmitter devices, such as Narzullaev et al. [23] which uses WiFi fingerprint as IPS to track assets and equipment in companies such as warehouses, factories, and hospitals. Yeo et al. [24] use WiFi fingerprints at shopping malls in South of Kuala Lumpur, Malaysia. Firdaus et al. [25] which use WiFi fingerprints based on user orientation to improve IPS. Another studies used Bluetooth (BLE) as transmitter, such as in Handojo et al. [5], Asmus [26], Davies [27], Skårberg and Sletten [28], and Setiawan et al. [29] that use it on the museum. Huh and Seo [30] and Thamm [31] that use Bluetooth on department store.

Every transmitter will have their own advantages and disadvantages ranging from price, size, range, energy consumption, installation difficulties, etc. This study chose to use BLE beacons (WEMOS LOLIN32 Lite) because (low) price consideration. So it's suitable to be implemented in various museums (small/big funds) without large cost necessity, considering not every museum has large funds. BLE beacons Figure 1 also have a small size (13x5 cm) so that they can easily be placed in various places in the museum space without disturbing the artifacts on display. In addition, BLE beacons also have easy installation so they are easily duplicated when needed [32]. In terms of energy consumption, BLE beacons have used Bluetooth 4.0 technology so that it only requires low energy. So, it is requires minimal battery maintenance can last up to more than 1 year). Meanwhile, to do location calculations, this study using the Trilateration method Figure 2 and Kalman Filter.

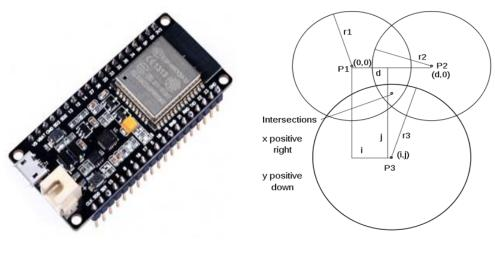


Figure 1. Bluetooth Low Energy Beacon

Figure 2. Trilateration

The research method of this study can be described as follows Figure 3. Some BLE beacons are placed in certain locations in the museum rooms. The coordinates of each BLE beacon are stored on the server.

- Each BLE beacons will broadcast their identification (UUID) using bluetooth signal. The museum application on user mobile phone will detect the beacon id that's around it
- Then, the application will then send the beacon id to the server. The server will send the location of the beacon on the museum.
- Based on this information, the application will calculate the user's location by calculating the BLE beacon strength signal (RSSI) using Trilateration dan Kalman Filter.
- The user location then sent to the server periodicaly

This data will be stored in a database on the server. The server will use this data collection to mapping the visitor's heat map. This visitor's heat map then could be use to improve knowledge about museum visitor's

TELKOMNIKA Telecommun Comput El Control, Vol. 18, No. 2, April 2020: 792 - 798

interests. Where museum visitors spend their time in the museum, how long the museum visitors stay in the particular locations/artifacts. Using this information the museum manager could find out the patterns of visitors when visiting the museum. Then, the museum manager could reorganize the placement of museum artifacts or the layout of the museum to provide interesting display information for museum visitors.

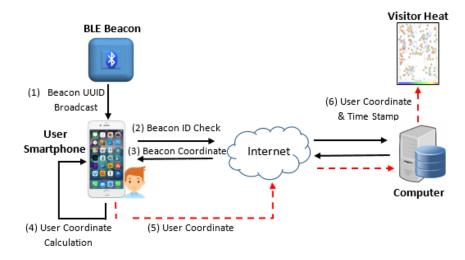


Figure 3. Bluetooth Low Energy Beacon

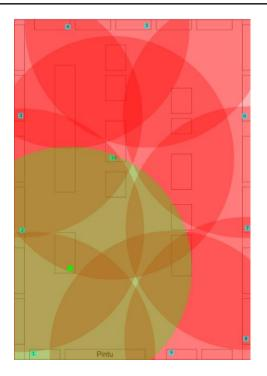
3. RESULTS AND ANALYSIS

As a place for testing, this study uses Trowulan Museum that located in the city of Mojokerto, East Java, Indonesia. Trowulan Museum is a museum that stores the relics of the Majapahit Kingdom (1293-1500 AD). Majapahit Kingdom was one of the largest ancient country that rule most of Indonesia, Singapore, and parts of Malaysia. The museum holds such as statues, war equipment, glassware, daily live tools, and others. This study try to cover 3 rooms in Trowulan Museum, namely the Metal Room (metal equipment, arms, etc), the Terracotta Room (contains glassware, jars, roof tile, etc), and the Sculpture Room (contains statue, sculpture, etc). Each room has a different area of 5x12 meters, 17x12 meters, and 21x21 meters. The Metal Room and the Terracotta room are both surrounded by walls, but the Sculpture Room is an open space room with a roof.

This study places a number of BLE beacons in each room. This BLE will provide a signal to detect the movement of museum visitors in the museum and detect how long they spend their time on each location. For implementation, this study place around 25 BLE beacons and records their location coordinates on computer server. This study also build a feature on the application that facilitate museum manager to simulate coverage range for each BLE beacon Figure 4. This will help the museum manager to find a suitable location for the beacon to cover all areas in the museum (using trilateration method).

The results of visitor mapping can be seen on the visitor's heat map Figure 5. Museum managers can find out the movements of museum visitors in the museum and how long they spend at each location. The red color means that many visitors are in a certain location and spend time there in a long period of time. With this data, the museum manager can analyze how many visitors come to visit a particular room or particular exhibits and how long they spend there. Using that knowledge, museum manager can conclude which room/artifact is rarely/frequently visited by museum visitors.

This study also tested the accuracy of location calculations for museum visitors. The test is done by comparing the real location data with the calculation position and taking 3 data of the highest BLE beacon signal strength that was successfully detected from the user's mobile phone. As shown in Figure 6 and Table 1 this this test is to estimate the pretinence in BLE beacons placement conducted in the terracotta room. Calculation of user location distance error is around 70-200 cm with average error distance of about 140 cm. From the tests conducted, it appears that the placement from the BLE beacons have a big influence on the accuracy of the user's location calculation. Where it emerged from testing number 1, 4, 5, and 8 Table 1 that have a low level of RSSI (around -100) also has a considerable error distance which is around 1.5 to 2 meters. Therefore, the application facilities for beacon laying simulation Figure 5 has an important role in estimating the range of each beacon and the coverage requirement for each room.



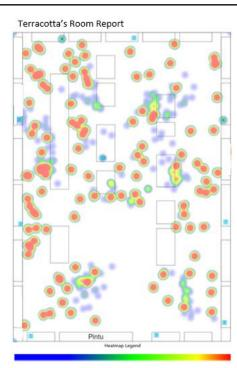
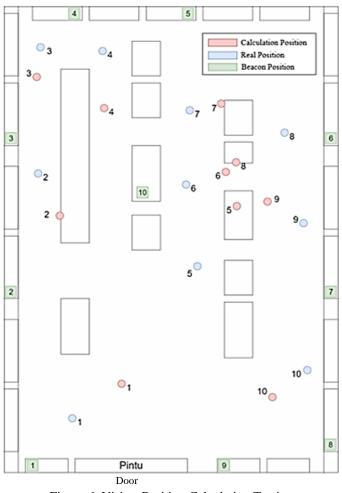
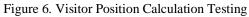


Figure 4. BLE Beacon coordinates map

Figure 5. Museum visitors movement heatmap





No	Real P	Real Position	RSSI Beacon ongest Detected)		Calculation Position		Distance Error (cm)	
	Х	Y	1	2	3	Х	Y	. ,
1	226.67	1466.67	-95.87	-100.00	-100.48	400.00	1342.67	154.12
2	106.67	586.67	-84.23	-84.53	-91.59	182.67	738.67	130.94
3	114.67	133.33	-84.00	-89.07	-89.09	101.33	242.67	72.14
4	333.33	146.67	-100.07	-92.23	-102.00	338.67	352.00	195.40
5	666.67	920.00	-100.31	-103.88	-106.40	805.33	704.00	203.28
6	626.67	626.67	-100.84	-99.52	-108.53	766.67	581.33	147.16
7	640.00	360.00	-95.89	-92.00	-93.39	750.67	336.00	69.24
8	973.33	440.00	-92.48	-103.51	-108.24	802.67	546.67	185.26
9	1040.00	765.33	-99.35	-102.55	-98.33	913.33	688.00	138.41
10	1053.33	1293.33	-94.67	-98.47	-102.09	930.67	1390.67	106.59
Average							140.59	

CONCLUSION 4.

This study tries to mapping the visitor location in the museum and how long visitors are in a particular location in the museum. This mapping uses indoor positioning system using BLE beacons. BLE beacons are placed in particular places in the museum room. The signals emitted by beacons are detected by the application that installed on the museum visitor's mobile phone. The application will calculate the location of visitors using trilateration method and kalman filter. The application then sends this information to the server computer. The data is then mapped on the museum map using a website application to find out the location and how long visitors are at a particular location in the museum. This information is displayed in the form of a heat map. Based on this information, museum managers can find out which locations are often/rarely visited by visitors and how long visitors spend at that particular location. Using this visitor mapping information, the museum manager can analyze whether there are any particular locations in the museum that museum visitors rarely pass, how many visitors enter each museum area in a particular time, which museum areas/artifacts that often visited by visitors, how long they spend time in each area and which artifacts get a lot of attention and time from visitors, whether each artifacts display placement is suitable to the museum's needs. With this information, the museum manager can rearrange display artifacts, manage the flow of visitors' routes, etc. With this information, the museum manager is expected to be able to evaluate the layout of the items on display.

Based on the accuracy testing of visitor location information in real locations compared to the calculation of the visitor location using signal strength of BLE beacons. The results showed that the error distance is around 70-200 cm with an average of 140 cm. So it can be concluded that the information obtained is sufficient enough to represent the position of museum visitors. This error distance level is obtained at locations where RSSI beacon detection is not in good condition. So, it can be concluded that the laying of beacons is very decisive in getting the expected data accuracy. This accuracy could be improve by redeploy particular beacon to another place.

ACKNOWLEDGEMENTS

This research was supported by Indonesia Directorate Research and Technology of Higher Education under grant 002/SP2H/P/K7/KM/2019. This research also support by Petra Christian University Mobile Computing Research Group.

REFERENCES

- UNESCO & Indonesia Tourism Ministry, "Practical Guide for Museum Revitalization in Indonesia," [1] UNESCO. 2011.
- Fopp M. A., "Managing Museums and Galleries. Routledge," USA and Canada: Taylor & Francis Ltd. 1997. [2]
- "Artifacts National Museum," 2013, [3] Jakarta Post, stolen from [Online], Available: https://www.thejakartapost.com/news/2013/09/13/artifacts-stolen-national-museum.html, Januari 2019.
- [4] Nicholls A, Pereira M, Sani M., "New trends in museums of the 21st century." The Learning Museum Network Project, 2013.
- [5] Handojo A., Lim R., Octavia T., Anggita J. K., "Museum Interactive Information Broadcasting Using Indoor Positioning System and Bluetooth Low Energy: a Pilot Project on Trowulan Museum Indonesia." Technology Innovation Management and Engineering Science International Conference, Bangkok, pp 237-242, Desember 2018.
- Wahid A., Kim S. M., Choi J., "Mobile Indoor Localization based on RSSI using Kalman Filter and Trilateration [6] Technique," International Conference on Machine Vision, 2015.
- [7] Röbesaat J., Zhang P., Abdelaal M., Oliver, "An Improved BLE Indoor Localization with Kalman-Based Fusion: An Experimental Study," Sensors, vol. 17, 2017.

- [8] Botturi L, Inversini A, Maria AD, "City Treasure: Mobile Games For Learning Cultural Heritage," Proceedings of Museum and the Web, Archives and Museums Information, April 2009.
- [9] Meiliana, Irmanti D, Hidayat M, Amalina N, Suryani D, "Mobile Smart Travelling Application for Indonesia Tourism," *Procedia Computer Science*, vol. 116, pp. 556-563, 2017.
- [10] Handojo A, Lim R, Andjarwirawan J, Sunaryo S, "Games and multimedia implementation on heroic battle of Surabaya: An android based Mobile Device Application," *Proceedings of Second International Conference on Electrical Systems*, pp. 619-629, 2015.
- [11] McGookin D, Tahiroğlu K, Vaittinen T, Kytö M, Monastero B, Vasquez JC, "Investigating tangential access for location-based digital cultural heritage applications," *International Journal of Human-Computer Studies*, vol. 122, pp. 196-210, February 2019.
- [12] Rolando A, Scandiffio A, "Mobile Applications as Tool for Exploiting Cultural Heritage in the Region of Turin and Milan," *International Archives of the Photogrammetry, Remote Sensing and Spatial Information Sciences*, vol. XL-5/W2, September 2013.
- [13] Handojo A, Andjarwirawan A, Sunaryo S, Lim R, "Heroic battle of Surabaya application based on android," *Journal of Engineering and Applied Sciences*, pp. 2396-2303, 2014.
- [14] Chivarov N, Ivanova V, D. Radev D, Buzov I. "Interactive presentation of the exhibits in the museums using mobile digital technologies," *IFAC Proceedings Volumes*, vol. 46, pp. 122-126, 2013.
- [15] Turan B, Keser H, "Museum Guide Mobile App: The Case of the Near East University Classical Car Museum," Social and Behavioral Sciences, vol. 131, pp. 278-285, May 2014.
- [16] Sara. "A Pocket-Sized Wonder in Virtual Reality, Media and Technology," 2016, [Online], Available: https://americanart.si.edu/blog/eye-level/2016/04/301/pocket-sized-wonder-virtual-reality/, Januari 2019.
- [17] Powell J. K., "Augmented Reality and Kinect Create Unique Art Experience at Cleveland Museum," 2016. [Online]. Available: https://www.forbes.com/sites/jenniferhicks/2016/10/27/augmented-reality-and-kincect-create-unique-artexperience-at-cleveland-museum/#324db3e73771, Januari 2019.
- [18] Falk J. H., "Museums Social Learning Spaces and Knowledge Producing Processes," Kulturstyrelsen, 2013
- [19] Ahmad S., Abbas M. Y., Yusof W. Z. M., Taib M. Z. M., "Adapting Museum Visitors as Participants Benefits their Learning Experience?" Social and Behavioral Sciences, pp.156-170, 2015.
- [20] M. Centenaro, L. Vangelista, A. Zanella and M. Zorzi, "Long-range communications in unlicensed bands: the rising stars in the IoT and smart city scenarios," *IEEE Wireless Communications*, vol. 23, no. 5, pp. 60-67, October 2016.
- [21] T. Adame, A. Bel, B. Bellalta, J. Barcelo and M. Oliver, "IEEE 802.11AH: the WiFi approach for M2M communications," *IEEE Wireless Communications*, vol. 21, no. 6, pp. 144-152, December 2014
- [22] M. Scherhäufl, M. Pichler, D. Müller, A. Ziroff and A. Stelzer, "Phase-of-arrival-based localization of passive UHF RFID tags," 2013 IEEE MTT-S International Microwave Symposium Digest (MTT), Seattle, WA, pp. 1-3, 2013.
- [23] Narzullaev A., Muminov Z., Ibragimov G., "Wi-Fi Signals Database Construction using Chebyshev Wavelets for Indoor Positioning Systems," *International Journal on Advanced Science Engineering Information Technology*, vol. 9, no. 1, 2019.
- [24] Yeo K. S., Ting A., Ng S. C., Chieng D., Anas N., "Wi-Fi Indoor Positioning Fingerprint Health Analysis for a Large Scale Deployment," *International Journal on Advanced Science Engineering Information Technology*, vol. 9, no. 4-2, 2018.
- [25] Firdaus, Ahmad N. Z., Sahibuddin S, "Fingerprint indoor positioning based on user orientations and minimum computation time," *TELKOMNIKA Telecommunication Computing Electronics and Control*, pp. 1740-1749, 2019.
- [26] Asmus K. N., "A System of Applications for the Integration of BLE Beacons in Museums," Master Thesis. Massachusetts: Massachusetts Institute of Technology, pp. 103-105, 2016.
- [27] Davies M, Furey E, Curran K, "Improving compliance with bluetooth device detection," TELKOMNIKA Telecommunication Computing Electronics and Control, vol 17, no. 5, pp. 2355-2369, 2019.
- [28] Skårberg J. R., Sletten K., "Using Bluetooth beacons in a Museum," *Master Thesis. Ohio: University of Ohio*, 2016.
 [29] Setiawan T., Irawan B., Osmond A. B., "Design Museum Guidance Application Based on Android Using Bluetooth Estimote," *e-Proceeding of Engineering*, vol.3, no. 2, pp. 2211, 2016.
- [30] Huh J. H., Seo K., "An Indoor Location-Based Control System Using Bluetooth Beacons for IoT Systems," Sensors, vol. 17, 2017.
- [31] Thamm A., Anke J., Haugk S., Radic D., "Towards the Omni-Channel: Beacon-Based Services in Retail," International Conference on Business Information Systems, pp. 181-192, June 2016.
- [32] F. Zafari, A. Gkelias and K. K. Leung, "A Survey of Indoor Localization Systems and Technologies," *IEEE Communications Surveys & Tutorials*, vol. 21, no. 3, pp. 2568-2599, 2019.